

Common Implementation Strategy for the Water Framework Directive (2000/60/EC)



Guidance document n.º 5

Transitional and Coastal Waters

Typology, Reference Conditions and Classification Systems





COMMON IMPLEMENTATION STRATEGY FOR THE WATER FRAMEWORK DIRECTIVE (2000/60/EC)

Guidance Document No 5

Transitional and Coastal Waters – Typology, Reference Conditions and Classification Systems

Produced by Working Group 2.4 - COAST

Disclaimer:

This technical document has been developed through a collaborative programme involving the European Commission, all the Member States, the Accession Countries, Norway and other stakeholders and Non-Governmental Organisations. The document should be regarded as presenting an informal consensus position on best practice agreed by all partners. However, the document does not necessarily represent the official, formal position of any of the partners. Hence, the views expressed in the document do not necessarily represent the views of the European Commission.

Europe Direct is a service to help you find answers to your questions about the European Union

New freephone number: 00 800 6 7 8 9 10 11

A great deal of additional information on the European Union is available on the Internet. It can be accessed through the Europa server (http://europa.eu.int).

Luxembourg: Office for Official Publications of the European Communities, 2003

ISBN 92-894-5125-4 ISSN 1725-1087

© European Communities, 2003 Reproduction is authorised provided the source is acknowledged.

Executive Summary

In May 2001 the Common Implementation Strategy was established. The objective of the Strategy has been to provide support to the implementation of the <u>Water Framework Directive</u> by developing coherent common understanding and guidance on key elements of the Directive.

The COAST working group was one of the working groups established within the Strategy. The remit of the group has been to develop a non-legally binding document providing Guidance on the implementation of Annexes II and V in relation to transitional and coastal waters.

This Guidance Document has been written over a relatively short period of time. A series of working group meetings were held and attended by technical experts and regulators from European Union Member States, Norway and some Accession States as well as experts representing Non-Governmental Organisations and Stakeholder organisations associated with water and environmental policy.

The Guidance is not prescriptive and will need to be adapted to fit local circumstances. It is also recognised that further work is required on the development of classification schemes as classification tools are tested and class boundaries are set.

The importance of continued communication between experts from different Member States is emphasised throughout the Guidance especially with respect to typology, reference conditions and classification.

Acknowledgements

The project has been funded and supported by the following organisations:

- Scotland and Northern Ireland Forum for Environmental Research (SNIFFER);
- Environment and Heritage Service (EHS), Northern Ireland;
- Scottish Environment Protection Agency (SEPA);
- Environment Agency of England and Wales;
- Bundesamt fuer Seeschifffahrt und Hydrographie (BSH), Germany;
- Umweltbundesamt (UBA), Germany;
- European Environment Agency;
- Ministry of Ecology and Sustainable Development, France;
- Seine-Normandie Water Agency, France;
- Swedish Environment Protection Agency;
- National Environmental Protection Agency (ANPA);

Foreword

The EU Member States, Norway and the European Commission have jointly developed a common strategy for supporting the implementation of the Directive 2000/60/EC establishing a framework for Community action in the field of water policy (the <u>Water Framework Directive</u>). The main aim of this strategy is to allow a coherent and harmonious implementation of this Directive. Focus is on methodological questions related to a common understanding of the technical and scientific implications of the <u>Water Framework Directive</u>.

One of the main short-term objectives of the strategy is the development of non-legally binding and practical Guidance Documents on various technical issues of the Directive. These Guidance Documents are targeted to those experts who are directly or indirectly implementing the Water Framework Directive in river basins. The structure, presentation and terminology are therefore adapted to the needs of these experts and formal, legalistic language is avoided wherever possible.

A working group referred to as COAST was established to produce a practical Guidance Document for the implementation of the Directive for transitional and coastal waters. The working group was established in summer 2001 and was led by the UK with France, Germany, Sweden and the EEA forming the steering group. The working group included representatives from each Member State as well as some candidate countries and non-governmental organisations (NGOs) and stakeholder organisations.

This Guidance is the outcome of COAST. It synthesises COAST activities and discussions since summer 2001. It builds on the input and feedback from a wide range of experts and stakeholders in EU Member States and candidate countries who were involved in the development of the Guidance through meetings, workshops, conferences and electronic communication, without binding them in any way to its content.

We, the water directors of the European Union, Norway, Switzerland and the countries applying for accession to the European Union, have examined and endorsed this Guidance during our informal meeting under the Danish Presidency in Copenhagen (21/22 November 2002). We would like to thank the participants of the Working Group and, in particular, the leaders, Claire Vincent and the steering group, for preparing this high quality document.

We strongly believe that this and other Guidance Documents developed under the Common Implementation Strategy will play a key role in the process of implementing the <u>Water Framework Directive</u>.

This Guidance Document is a *living document* that will need continuous input and improvements as application and experience build up in all countries of the European Union and beyond. We agree, however, that this document will be made publicly available in its current form in order to present it to a wider public as a basis for carrying forward ongoing implementation work.

Moreover, we welcome that several volunteers have committed themselves to test and validate this and other documents in the so-called pilot river basins across Europe during 2003 and 2004 in order to ensure that the Guidance is applicable in practice.

We also commit ourselves to assess and decide upon the necessity for reviewing this document following the pilot testing exercises and the first experiences gained in the initial stages of the implementation.

Table of Contents

INTRO	DDUCTION - A GUIDANCE DOCUMENT: WHAT FOR?	1
To wi	HOM IS THIS GUIDANCE DOCUMENT ADDRESSED?	1
	CAN YOU FIND IN THIS GUIDANCE DOCUMENT?	
SECTI	ON 1 - INTRODUCTION - IMPLEMENTING THE DIRECTIVE	4
1.1.	DECEMBER 2000: A MILESTONE FOR WATER POLICY	4
1.2.	THE WATER FRAMEWORK DIRECTIVE: NEW CHALLENGES IN EU WATER POLICY	
1.3.	WHAT ARE THE KEY ACTIONS THAT MEMBER STATES NEED TO TAKE?	
1.4. 1.5.	CHANGING THE MANAGEMENT PROCESS – INFORMATION, CONSULTATION AND PARTICIPATION INTEGRATION: A KEY CONCEPT UNDERLYING THE WATER FRAMEWORK DIRECTIVE	
1.6.	WHAT IS BEING DONE TO SUPPORT IMPLEMENTATION?	
1.7.	THE COAST WORKING GROUP (CIS WG 2.4)	
SECTI	ON 2 - THE COMMON UNDERSTANDING OF TERMS RELATED	
	ANSITIONAL AND COASTAL WATERS	12
1011		
2.1.	DEFINITIONS OF TRANSITIONAL AND COASTAL WATERS	
2.2.	DEFINING SURFACE WATER BODIES WITHIN TRANSITIONAL AND COASTAL WATERS	
2.3.	DEFINING TRANSITIONAL WATERS	
2.4.	ASSIGNING COASTAL WATERS WITHIN THE RIVER BASIN DISTRICT	
2.5. 2.6.	TERRITORIAL WATERS	
2.0.	WETLANDS	
		. 20
	ON 3 – GUIDANCE FOR TYPOLOGY IN TRANSITIONAL AND	~=
COAS	TAL WATERS	27
3.1.	INTRODUCTION TO TYPOLOGY	. 27
3.2.	THE PROCESS OF TYPING	
3.3.	THE DEVELOPMENT OF TYPOLOGY GUIDANCE	
3.4.	COMMON FRAMEWORK FOR THE USE OF FACTORS FOR SYSTEM B	
3.5.	HOW COULD THE FACTORS BE USED?	. 33
SECTI	ON 4 - GUIDANCE ON THE DEVELOPMENT OF BIOLOGICAL	
REFER	RENCE CONDITIONS FOR COASTAL AND TRANSITIONAL	
WATE	RS	36
	INTRODUCTION	
4.1. 4.2.	REFERENCE CONDITIONS AND THE RANGE OF NATURAL VARIATION	
4.2.	THE RELATIONSHIP BETWEEN REFERENCE CONDITIONS, HIGH STATUS AND THE ECOLOGICAL	
٦.٥.	QUALITY RATIO	39
4.4.	BIOLOGICAL QUALITY ELEMENTS REQUIRING REFERENCE CONDITIONS	
4.5.	METHODS FOR DETERMINING REFERENCE CONDITIONS	
4.6.	THE SELECTION OF A REFERENCE NETWORK OF HIGH STATUS SITES	. 43
4.7.	EXCLUSION OF QUALITY ELEMENTS WITH HIGH NATURAL VARIABILITY	
4.8.	REFERENCE CONDITIONS AND OTHER SIGNIFICANT ANTHROPOGENIC IMPACTS	
4.9.	UPDATING REFERENCE CONDITIONS	
4.10.	REFERENCE CONDITIONS / HIGH STATUS STUDIES	. 40

COM	EX A - KEY ACTIVITIES AND THE WORKING GROUPS OF THE MON IMPLEMENTATION STRATEGY	
	RENCES	93
7.3. 7.4.	CLASSIFICATIONTHE PROMOTION OF COMMUNICATION	
7.1. 7.2.	TYPOLOGY	90
SECT	ION 7 - SUMMARY AND CONCLUSIONS	90
6.7.	SUPPORTING ELEMENTS (HYDROMORPHOLOGICAL AND PHYSICO-CHEMICAL)	
6.6.	CLASSIFICATION SCHEMES FOR BIOLOGICAL QUALITY ELEMENTS	
6.5.	Fish	
6.4.	BENTHIC INVERTEBRATE FAUNA	
6.2. 6.3.	PHYTOPLANKTONOTHER AQUATIC FLORA	
6.1.	Introduction	
SECT	ION 6 - TOOLBOX	66
5.7.	THE RELATIONSHIP BETWEEN CHEMICAL AND ECOLOGICAL STATUS	64
	Elements	
5.6.	CLASSIFICATION OF THE HYDROMORPHOLOGICAL AND PHYSICO-CHEMICAL SUPPORTING	0 /
5.5.	CLASSIFICATION OF THE BIOLOGICAL QUALITY ELEMENTS.	
5.3. 5.4.	BASIC PRINCIPLES UNDERPINNING CLASSIFICATION	
5.2.	ECOLOGICAL STATUS CLASSES AND THE ECOLOGICAL QUALITY RATIO	
5.1.	INTRODUCTION TO CLASSIFICATION.	

Introduction - A Guidance Document: What For?

This document aims to guide experts and stakeholders in the implementation of the Directive 2000/60/EC establishing a framework for Community action in the field of water policy (the <u>Water Framework Directive</u> – "the Directive"). It focuses on the key requirements for implementation of the Directive in relation to coastal and transitional waters.

TO WHOM IS THIS GUIDANCE DOCUMENT ADDRESSED?

If this is your task, we believe the Guidance will help you in *doing the job*, if you or your team are:

- ➤ Developing typology, producing descriptions of reference conditions or developing classification schemes for coastal and transitional waters;
- ➤ Reporting the status of coastal and transitional waters to the European Union as required by the Directive;
- Using the results of the classification of coastal and transitional waters to develop policy;
- > Implementing related parts of the Directive such as the Intercalibration or Pilot River Basin Studies exercises.



Look out! The methodology from this Guidance Document can be adapted to regional and national circumstances.

The Guidance Document proposes a European approach. Because of the diversity of coastal and transitional waters across Europe the document has been kept as general as possible whilst still trying to provide a practical level of guidance.

WHAT CAN YOU FIND IN THIS GUIDANCE DOCUMENT?



The Common Understanding of Terms

- 2.1. What are transitional and coastal waters?
- 2.2. How should surface water bodies be defined within transitional and coastal waters?
- 2.3. What methods may be used to define transitional waters?
- 2.4. How should coastal water bodies be assigned to a River Basin District?
- 2.5. How does the Directive deal with territorial waters?
- 2.6. Are marine lagoons described as transitional or coastal waters?
- 2.7. How does the Directive deal with wetlands associated with transitional and coastal waters?





- 3.1. What is the purpose of typology?
- 3.2. How should typing coastal and transitional waters be carried out?
- 3.3. How was the typology Guidance developed?
- 3.4. Which factors should be used for typing coastal and transitional waters?
- 3.5. How should these factors be used?

Reference Conditions



- 4.1. What are reference conditions?
- 4.2. How do reference conditions deal with the range of natural variation?
- 4.3. How do reference conditions relate to high status and the EQR?
- 4.4. What are the biological quality elements that require a description of reference conditions?
- 4.5. What methods are available for defining reference conditions?
- 4.6. How should a reference network of high status sites be selected?
- 4.6. Can quality elements with high natural variability be excluded?
- 4.6.1. Can water bodies with non-indigenous species or with fishing activities be at high status?
- 4.7. How often should reference conditions be updated?
- 4.8. Are any examples of reference conditions available?

Classification



- 5.1. Which quality elements should be used to determine ecological status?
- 5.2. How does the classification of ecological status relate to the ecological quality ratio?
- 5.3. Which basic principles should be incorporated into classification schemes and tools?
- 5.4. How can the uncertainty of misclassification be reduced?
- 5.5. What are the biological quality elements that must be included in classification?
- 5.6. Which hydromorphological and physico-chemical quality elements should be included in classification?
- 5.7. Are there any existing classification schemes and tools that could be used for the purposes of the WFD?



Look out! What you will not find in this Guidance Document:

- Guidance for coastal and transitional waters that are designated as Heavily Modified water bodies;
- A definitive typology for coastal and transitional waters;
- A set of reference conditions;
- A definitive classification tool or scheme;
- Guidance relating to lakes, rivers (WG 2.3) groundwaters and heavily modified water bodies (WG 2.2).

Historically there has been only limited classification in the transitional and coastal waters of Europe. Existing classification tools have relied heavily on expert judgement. Therefore this Guidance Document makes suggestions of schemes, tools and best practice which will have to be tested and developed over the next few years.

Section 1 - Introduction - Implementing the Directive.

This Section introduces you to the overall context for the implementation of the <u>Water Framework Directive</u> (WFD) and informs you of the initiatives that led to the production of this Guidance Document.

1.1. DECEMBER 2000: A MILESTONE FOR WATER POLICY

A long negotiation process

December 22, 2000, will remain a milestone in the history of water policies in Europe: on that date, the WFD (or the Directive 2000/60/EC of the European Parliament and of the Council of 23 October 2000 establishing a framework for Community action in the field of water policy) was published in the Official Journal of the European Communities and thereby entered into force!

This Directive is the result of a process of more than five years of discussions and negotiations between a wide range of experts, stakeholders and policy makers. This process has stressed the widespread agreement on key principles of modern water management that form today the foundation of the WFD.

1.2. THE WATER FRAMEWORK DIRECTIVE: NEW CHALLENGES IN EU WATER POLICY

What is the purpose of the Directive?

The Directive establishes a framework for the protection of all waters (including inland surface waters, transitional waters, coastal waters and groundwater) which:

- Prevents further deterioration of, protects and enhances the status of water resources;
- Promotes sustainable water use based on long-term protection of water resources;
- ➤ Aims at enhancement, protection and improvement of the aquatic environment through specific measures for the progressive reduction of discharges, emissions and losses of priority substances and the cessation or phasing-out of discharges, emissions and losses of the priority hazardous substances;
- > Ensures the progressive reduction of pollution of groundwater and prevents its further pollution;
- Contributes to mitigating the effects of floods and droughts.

...and what is the key objective?

Overall, the Directive aims at achieving good water status for all waters by 2015.

1.3. WHAT ARE THE KEY ACTIONS THAT MEMBER STATES NEED TO TAKE?

- ➤ To identify the individual river basins lying within their national territory and assign them to River Basin Districts (RBDs) and identify competent authorities by 2003 (*Article 3, Article 24*);
- ➤ To characterise river basin districts in terms of pressures, impacts and economics of water uses, including a register of protected areas lying within the river basin district, by 2004 (*Article 5, Article 6, Annex II, Annex III*);
- ➤ To carry out, jointly and together with the European Commission, the intercalibration of the ecological status classification systems by 2006 (*Article 2 (22), Annex V*);
- ➤ To make operational the monitoring networks by 2006 (*Article 8*);
- ➤ Based on sound monitoring and the analysis of the characteristics of the river basin, to identify by 2009 a programme of measures for achieving cost-effectively the environmental objectives of the WFD (*Article 11, Annex III*);
- ➤ To produce and publish River Basin Management Plans (RBMPs) for each RBD including the designation of heavily modified water bodies, by 2009 (*Article 13*, *Article 4.3*);
- To implement water pricing policies that enhance the sustainability of water resources by 2010 (*Article 9*);
- To make the measures of the programme operational by 2012 (*Article 11*);
- To implement the programmes of measures and achieve the environmental objectives by 2015 (*Article 4*).

 Table 1.1.
 Timetable of Implementation of the Water Framework Directive.

Year	Requirements
2000	Directive Adopted
2003	Transpose into National law
	Identify River Basin Districts and Competent Authorities
	Identify draft register of intercalibration sites
2004	Characterisation of water bodies, including Heavily Modified water bodies
	Review pressures and impacts and identify sites at risk of not meeting the environmental objective of 'good status'
	Establish register of Protected Areas
	Undertake economic analysis of water use
	Final register of intercalibration sites
2006	Comprehensive monitoring programmes operational
2007	Repeal some Directives
2008	Publish Draft River Basin Management Plans which will include a first draft of the classification of water bodies
2009	River Basin Management Plans produced to include final classification of the ecological status of water bodies
	Programme of measures for each RBD
2010	Water pricing policies contribute to environmental objectives
2013	Repeal some Directives
2015	"Good" Status to be achieved



Look Out!

Member States may not always reach good water status for all water bodies of a river basin district by 2015, for reasons of technical feasibility, disproportionate costs or natural conditions. Under such circumstances that will be specifically explained in the RBMPs, the WFD offers the opportunity to Member States to engage in two further six- year cycles of planning and implementation of measures.

1.4. CHANGING THE MANAGEMENT PROCESS – INFORMATION, CONSULTATION AND PARTICIPATION

Article 14 of the Directive specifies that Member States shall encourage the active involvement of all interested parties in the implementation of the Directive and development of river basin management plans. Also, Member States will inform and consult the public, including users, in particular for:

- ➤ The timetable and work programme for the production of river basin management plans and the role of consultation at the latest by 2006;
- ➤ The overview of the significant water management issues in the river basin at the latest by 2007;
- ➤ The draft river basin management plan, at the latest by 2008.

1.5. INTEGRATION: A KEY CONCEPT UNDERLYING THE WATER FRAMEWORK DIRECTIVE

The concept central to the WFD is *integration* which is seen as key to the management of water protection within the river basin district:

- ➤ **Integration of environmental objectives**, combining quality, ecological and quantity objectives for protecting highly valuable aquatic ecosystems and ensuring a general good status of other waters;
- ➤ **Integration of all water resources**, combining fresh surface water and groundwater bodies, wetlands, coastal water resources **at the river basin scale**;
- ➤ Integration of all water uses, functions and values into a common policy framework, i.e. investigating water for the environment, water for health and human consumption, water for economic sectors, transport, leisure, water as a social good;
- ➤ Integration of disciplines, analyses and expertise, combining hydrology, hydraulics, ecology, chemistry, soil sciences, technology engineering and economics to assess current pressures and impacts on water resources and identify measures for achieving the environmental objectives of the Directive in the most cost-effective manner;
- ➤ Integration of water legislation into a common and coherent framework. The requirements of some old water legislation (e.g. the Freshwater Fish Directive) have been reformulated in the WFD to meet modern ecological thinking. After a transitional period, these old Directives will be repealed. Other pieces of legislation (e.g. the Nitrates Directive and the Urban Wastewater Treatment Directive) must be co-ordinated in river basin management plans where they form the basis of the programmes of measures;
- ➤ Integration of all significant management and ecological aspects relevant to sustainable river basin planning including those which are beyond the scope of the Water Framework Directive such as flood protection and prevention;

- > Integration of a wide range of measures, including pricing and economic and financial instruments, in a common management approach for achieving the environmental objectives of the Directive. Programmes of measures are defined in River Basin Management Plans developed for each river basin district;
- ➤ Integration of stakeholders and the civil society in decision making, by promoting transparency and information to the public, and by offering an unique opportunity for involving stakeholders in the development of river basin management plans;
- ➤ Integration of different decision-making levels that influence water resources and water status, whether local, regional or national, for effective management of all waters;
- ➤ Integration of water management from different Member States, for river basins shared by several countries, existing and/or future Member States of the European Union.



Look out! A number of international marine conventions deal with the protection of large maritime areas such as the North East Atlantic (OSPAR), the Baltic (HELCOM) and the Mediterranean (BARCOM). These Conventions deal with many marine environmental protection issues including the issue of transboundary pollution. Throughout the drafting of this Guidance the COAST working group has tried to ensure good linkages with these Conventions and to build on the sound science that has already been developed. It is the intention to continue to improve the linkages between the Marine Conventions and the EU under the imminent EU Marine Strategy.

1.6. WHAT IS BEING DONE TO SUPPORT IMPLEMENTATION?

Activities to support the implementation of the WFD are under way in both Member States and in countries candidate for accession to the European Union. Examples of activities include consultation of the public, development of national Guidance, pilots for testing specific elements of the Directive or the overall planning process, discussions on the institutional framework or launching of research programmes dedicated to the WFD.

May 2001 - Sweden: Member States, Norway and the European Commission agreed a Common Implementation Strategy

The main objective of this strategy is to provide support to the implementation of the WFD by developing a coherent and common understanding and guidance on key elements of this Directive. Key principles in this common strategy include sharing information and experiences, developing common methodologies and approaches, involving experts from candidate countries and involving stakeholders from the water community.

In the context of this common implementation strategy, a series of working groups and joint activities has been launched to develop and test non-legally binding Guidance (see *Annex A of this Guidance Document*). A strategic co-ordination group oversees these working groups and reports directly to the water directors of the European Union and Commission that play the role of overall decision body for the Common Implementation Strategy.

1.7. THE COAST WORKING GROUP (CIS WG 2.4)

The COAST working group was created specifically to deal with the issues relating to transitional and coastal waters and to produce a non-legally binding document of practical advice for implementing the WFD, specifically Annexes II and V, in relation to these waters. The members of the working group included technical experts and regulators from European Union Member States, Norway and some Accession States as well as experts representing NGOs and Stakeholders organisations associated with water and environmental policy.



Look out! You can contact the experts involved in the COAST activities

A complete list of COAST members with full contact details is in *Annex B* of this Guidance Document. If you need input into your own activities, please contact a member from COAST in your country. If you want more information on specific pilot studies (Annex C), or classification tools and schemes and tools presented in the toolbox (Section 6) you may directly contact those people from the relevant Member State.

To ensure adequate input and feedback from a wide audience during the drafting of this document, the COAST group organised a series of working group meetings and workshops as well as widely circulating draft documents for comments.

Development of this Guidance Document was an interactive process. Between September 2001 and September 2002 a large number of experts and stakeholders have been involved in the development of this Guidance. The process has included the following activities:

- Regular meetings of the 40 or more experts and stakeholder members of COAST;
- A series of **meetings of the Steering Group** (representatives from UK (lead), France, Germany, Sweden and EEA). These meetings guided the project and agreed on the final structure and format;
- Organisation of three eco-region workshops (Baltic, Mediterranean and North-East Atlantic) on typology;
- ➤ The **collation of draft coastal and transitional types** from Member States. The purpose of this exercise was four-fold:
 - to determine the approximate number of coastal and transitional types;
 - to prevent Member States assigning different names to the same types and *vice versa*;

- to identify where Member States have the same type and may therefore be able to share reference conditions;
- to assist in the identification of suitable types for intercalibration.
- ➤ A series of **reference condition pilot studies** were carried out by several Member States and the lessons learnt from these have contributed to the Guidance Document;
- Invitation of experts from other working groups to attend COAST meetings;
- > Experts from COAST attending the meetings of other working groups;
- ➤ Regular interactions with experts from other working groups of the Common Implementation Strategy:
 - WG 2.1 (Assessment of pressures and impacts);
 - WG 2.2 (Designation of heavily modified water bodies);
 - WG 2.3 (Reference conditions and classification for freshwater);
 - WG 2.5 (Intercalibration);
 - WG 2.7 (Monitoring).

The links established with these working groups have resolved some of the issues encountered by COAST and also highlighted areas that needed consideration and discussion (Figure 1);

➤ The working group leader, Claire Vincent, attended regular meetings of the Strategic Co-ordination Group and Working Group Leaders in Brussels throughout the development of the Guidance.

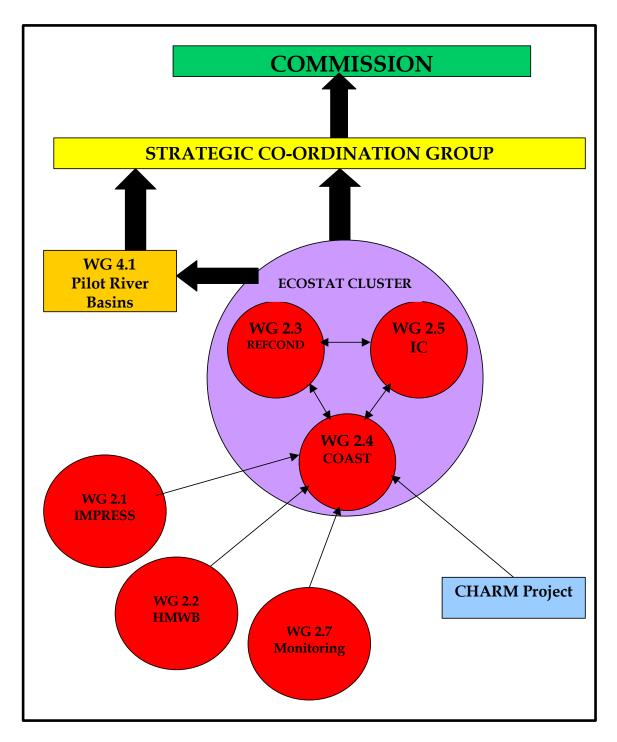


Figure 1.1. Links between COAST, the Commission, other CIS working groups and European funded projects.

Section 2 - The Common Understanding of Terms related to Transitional and Coastal Waters.

This Section provides guidance on the language used in the Directive for transitional and coastal waters.

2.1. DEFINITIONS OF TRANSITIONAL AND COASTAL WATERS

2.1.1. The Directive defines **transitional waters** as:

Article 2 (6)

"'Transitional waters' are bodies of surface water in the vicinity of river mouths which are partly saline in character as a result of their proximity to coastal waters but which are substantially influenced by freshwater flows."

- 2.1.2. Further guidance is given in Section 2.3 on defining transitional waters.
- 2.1.3. The Directive defines **coastal waters** as:

Article 2 (7)

"Coastal water' means surface water on the landward side of a line, every point of which is at a distance of one nautical mile on the seaward side from the nearest point of the baseline from which the breadth of territorial waters is measured, extending where appropriate up to the outer limit of transitional waters."

- 2.1.4. The ecological status of coastal waters should be classified from the landward extent of either the coastal or transitional waters out to one nautical mile from the baseline. According to the United Nations Convention on the Law of the Sea (UNCLOS) the baseline is measured as the low-water line except along the mouths of estuaries and heads of bays where it cuts across open water. Along highly indented coastlines, bays, mouths of estuaries or coastlines with islands, the baseline can be drawn as a straight line. Each Member State has a legislative baseline associated with this definition.
- 2.1.5. The Directive gives no indication of the landward extent of either transitional or coastal waters. One of the hydromorphological quality elements for both transitional and coastal waters is the structure of the intertidal zone. Since it is likely that some of the quality elements may be monitored within the intertidal area, it is recommended that transitional and coastal water bodies include the intertidal area from the highest to the lowest astronomical tide.

2.2. DEFINING SURFACE WATER BODIES WITHIN TRANSITIONAL AND COASTAL WATERS

Annex II 1.1

"Member States shall identify the location and boundaries of bodies of surface water and shall carry out an initial characterisation of all such bodies".

2.2.1. The Directive requires surface waters within the River Basin District to be split into water bodies (Figure 2.1). Water bodies represent the classification and management unit of the Directive. A range of factors will determine the identification of water bodies. Some of these will be determined by the requirements of the Directive and others by practical water management considerations.

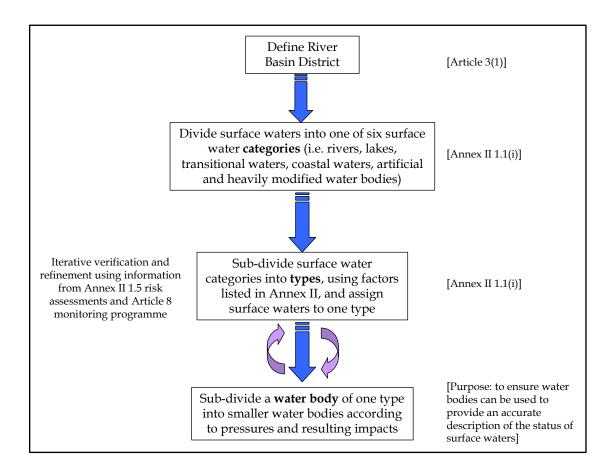


Figure 2.1. Summary of suggested hierarchical approach to the identification of surface water bodies.

2.2.2. This paper provides guidance on defining water bodies specific to coastal and transitional waters. A separate horizontal Guidance Document is available which specifically gives guidance on the term 'water body' and the identification of water bodies (WFD CIS Guidance Document No 2.).

Surface Water Categories

Annex II 1.1(i)

"The surface water bodies within the river basin district shall be identified as falling within either one of the following surface water categories – rivers, lakes, transitional waters or coastal waters – or as artificial surface water bodies or heavily modified surface water bodies."

2.2.3. The first stage in describing surface water bodies is to assign all surface waters to a surface water category – rivers, lakes, transitional waters or coastal waters – or to artificial surface water bodies or heavily modified surface water bodies (Figure 2.2).

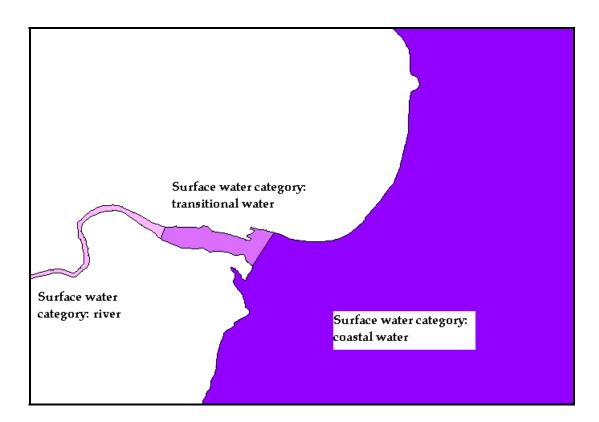


Figure 2.2. Surface Water Categories.

Surface Water Types

Annex II 1.1(ii)

"For each surface water category, the relevant surface water bodies within the river basin district shall be differentiated according to type. These types are those defined using either 'system A' or 'system B'."

2.2.4. The Directive recognises that the ecological character of surface waters will vary according to their different physical regimes. For example, a marine scientist expects to find different biological communities on an exposed Atlantic rocky shore compared to a fjord, a bay in the Baltic or a Mediterranean coastal lagoon. Examples of surface water types are shown in Figure 2.3. The purpose of assigning water bodies to a physical type is to ensure that valid comparisons of its ecological status can be made. For each type reference conditions must also be described, as these form the 'anchor' for classification of the water bodies status or quality. Guidance on how to type surface water bodies is given in Section 3.

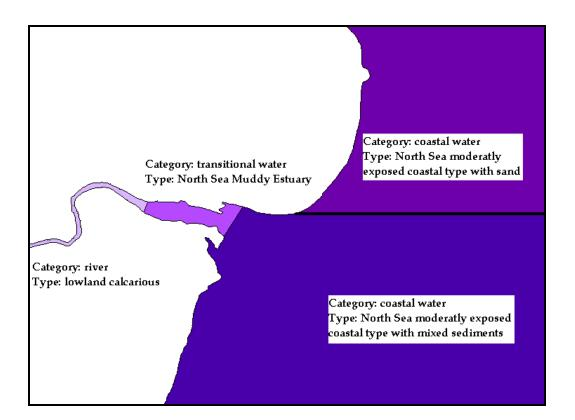


Figure 2.3. Types of surface water.

Surface Water Bodies

Article 2(10)

"Body of surface water" means a discrete and significant element of surface water such as a lake, a reservoir, a stream, river or canal, part of a stream, river or canal, a transitional water or a stretch of coastal water.

- 2.2.5. The water body is the management unit of the Directive.
- 2.2.6. Water bodies may be identified for all surface waters (natural, heavily modified and artificial waters). This step is of major importance for the implementation process because water bodies represent the units that will be used for reporting and assessing compliance with the Directive's principal environmental objectives.
- 2.2.7. To assign a single classification and effective environmental objectives to a water body it may be necessary to divide an area which is of one type further into two or more separate water bodies (Figure 2.4.). Water bodies may not spread over two types because reference conditions and hence environmental objectives are type specific.

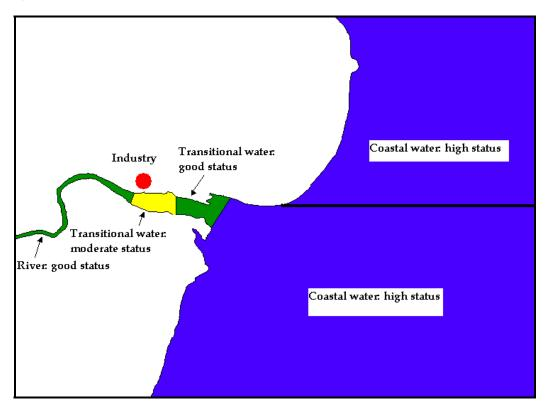


Figure 2.4. Surface water bodies. The colours used relate to those stated in Annex V 1.4.2 for reporting.

- 2.2.8. According to the definition in the Directive, water bodies must be "discrete and significant". This means that they must not be arbitrary sub-divisions of river basin districts, that they must not overlap with each other, nor be composed of elements of surface water that are not contiguous.
- 2.2.9. The Directive specifies that rivers and coastal waters may be sub-divided. It is assumed that transitional waters may also be sub-divided as long as the resulting water bodies are discrete and significant (Figure 2.5). In the case of coastal waters, stretches of open coast are often continuous (unless divided by transitional waters); here subdivisions may follow significant changes in substratum, topographies or aspect.

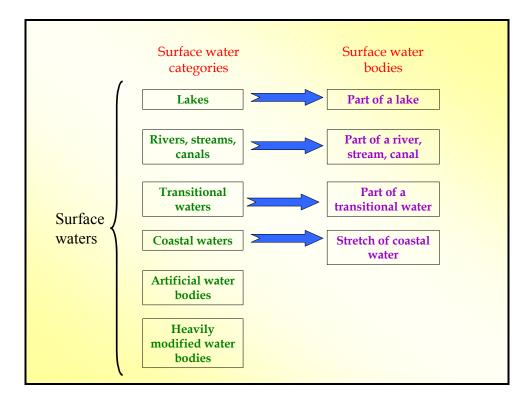


Figure 2.5. The splitting of surface water categories into surface water bodies.

2.2.10. The need to keep separate two or more contiguous water bodies of the same type depends upon the pressures and resulting impacts. For example, a discharge may cause organic enrichment in one water body but not in the other. Such an area of one type could therefore be divided into two separate water bodies with different classifications. If there were no impact from the discharge it would not be necessary to divide the area into two water bodies as it would have the same classification and should be managed as one entity.



Look out! The Directive only requires sub-divisions of surface water that are necessary for the clear, consistent and effective application of its objectives. Sub-divisions of coastal and transitional waters into smaller and smaller water bodies that do not support this purpose should be avoided.

2.2.11. Every six years from 2013, Member States must review the characterisation of water bodies, including the type-specific reference conditions, so as to reflect greater understanding and knowledge of the systems and natural variability including climate change. In this review, water bodies whose status changes may be merged with adjacent water bodies of the same status **and** the same type.

Article 5(2)

"The analyses and reviews mentioned under" [Article 5] "paragraph 1 shall be reviewed, and if necessary updated at the latest 13 years after the date of entry into force of this Directive and every six years thereafter."

2.3. DEFINING TRANSITIONAL WATERS

2.3.1. The Directive defines transitional waters as:

Article 2 (6)

"Transitional waters' are bodies of surface water in the vicinity of river mouths which are partly saline in character as a result of their proximity to coastal waters but which are substantially influenced by freshwater flows."

- 2.3.2. When defining transitional waters for the purposes of the WFD, it is clear that the setting of boundaries between transitional waters, freshwaters and coastal waters must be ecologically relevant.
- 2.3.3. Transitional waters are:
 - (1) "...in the vicinity of a river mouth" meaning close to the end of a river where it mixes with coastal waters;
 - (2)"...partly saline in character" meaning that the salinity is generally lower than in the adjacent coastal water;
 - (3)"...substantially influenced by freshwater flow" meaning that there is a change to salinity or flow.
- 2.3.4. If riverine dynamics occur in a plume outside the coastline because of high and strong freshwater discharge, the transitional water may extend into the sea area (allowed in definition 1).
- 2.3.5. For the purposes of the Directive, the main difference between transitional and coastal waters is the inclusion of the abundance and composition of fish fauna in

the list of biological quality elements for the classification assessment of transitional waters.

- 2.3.6. Transitional waters are usually characterised by their morphological and chemical features in relation to the size and nature of the inflowing rivers. Many different methods might be used to define them but the method should be relevant ecologically. This will ensure reliable derivation of type-specific biological reference conditions.
- 2.3.7. In certain areas of the Baltic Sea, such as the Bothnian Bay, the salinity of coastal water is similar to that of fresh water. As a result riverine fresh water life may extend into the adjacent coastal water. However, because of the different physical characteristics (flow dynamics) of a river and coastal water (Article 2(6)), the same biological community falls into two different categories of surface waters (river coastal) and hence must be separated into two different water bodies, as required by the Directive. In such cases the delimitation of a transitional water might be superfluous.

Defining the seaward boundary of transitional waters

- 2.3.8. To assist Member States in defining the seaward boundary of transitional waters, four methods are proposed.
 - 1. The use of boundaries defined under other European and national legislation such as the Urban Waste Water Treatment Directive;
 - 2. Salinity gradient;
 - 3. Physiographic features;
 - 4. Modelling.
- 2.3.9. Member States should select the most ecologically relevant method for their own situation. The use of one or more of these approaches will allow comparisons across all Member States.

The use of boundaries defined under other European and National legislation

- 2.3.10. Where boundaries of transitional waters were defined for the purposes of existing legislation, they may be used to define transitional waters under the WFD as long as they are consistent with the WFD categories.
- 2.3.11. Article 17(1) and (2) of the Urban Waste Water Treatment Directive (91/271/EC) gave Member States the task of establishing an implementation programme to include information on discharges into different types of water bodies, which might have implicated defining the outer (seaward) limit of estuaries. Each Member State used its own individual method. These boundaries are likely to have been drawn for most sizeable estuaries and could be used to define transitional waters for the purposes of the WFD.

Salinity gradient

- 2.3.12. If salinity measurements exist, the outer boundary should be drawn where the salinity of the transitional water is usually substantially lower than the salinity of the adjacent coastal water. By definition, the transitional water must also be substantially influenced by freshwater flows.
- 2.3.13. For larger rivers the influence of freshwater is likely to extend into coastal waters (Figure 2.6).

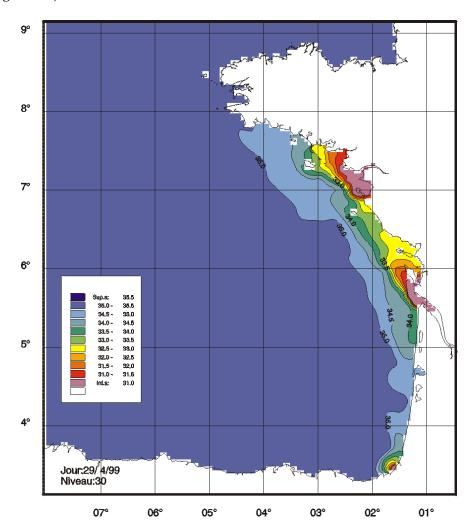


Figure 2.6. Examples of the plumes of the Loire and Gironde estuaries on the French Atlantic coast. The extension of the plume (salinity gradient) varies according to freshwater flow and tide conditions.

Physiographic features

2.3.14. Where morphological boundaries lie close to enclosing geographic features such as headlands and islands, such features may be used to define the boundary.

This is acceptable in some cases such as bar-built estuaries (Figure 2.7) whose morphological features may also coincide with biological boundaries.

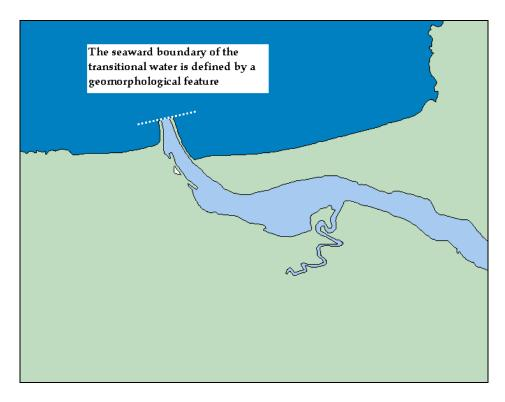


Figure 2.7. Bar-built estuary showing that geomorphological and biological limits of transitional waters can coincide.

Modelling

2.3.15 Models may be designed to predict the size of transitional waters. This method may be applicable where no estuary boundary has been defined for the purpose of existing legislation and where no suitable salinity data are available. Models may be used to estimate the area of water of a salinity substantially less than the salinity of the adjacent coastal water.

Defining the freshwater boundary of transitional waters

- 2.3.16. Annex II 1.2.3. and 1.2.4 of the Directive defines freshwater as less than 0.5 salinity.
- 2.3.17. There are two main methods for defining the freshwater boundary of transitional waters: the fresh/salt water boundary or the tidal limit (Figure 2.8). In some large estuaries, the tidal limit can be several tens of kilometres further inland than the freshwater/salt water boundary.

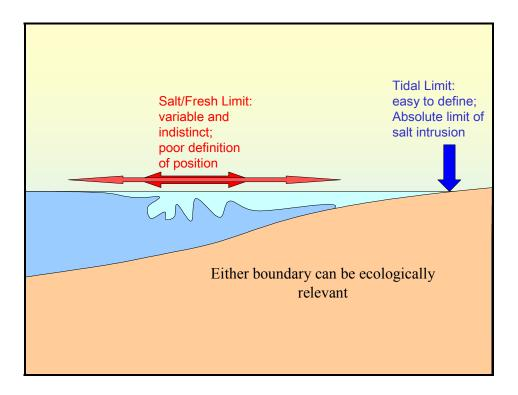


Figure 2.8. Methods for defining the freshwater boundary of transitional waters.

2.3.18. It is suggested that either the fresh /salt boundary or the tidal limit be used to define the freshwater boundary of transitional waters depending upon which method is most suitable to local circumstances. Whichever method is used, it is clear that all transitional waters must abut freshwater, leaving no section of the system unassigned to a surface water category.

The Minimum Size of Transitional Waters

2.3.19. The Directive gives no indication of the minimum size of transitional waters to be identified as separate water bodies. Although catchment size may be used as a guideline for the size of identified transitional waters, it should be considered with other factors such as the size, length, volume, river, discharge and the

nature of the mixing zone. Most importantly it must meet the water body definition (Article 2.10) of being a 'discrete and significant' element of surface water. Significant could mean in terms of size or risk of failing to meet good ecological status.

2.3.20. The horizontal Guidance on water bodies (WFD CIS Guidance Document No. 2) gives no guidance on the minimum size for transitional or coastal water bodies. It does however state that Member States have the flexibility to decide whether the purposes of the Directive, which apply to all surface waters, can be achieved without the identification of every minor but discrete element of surface water as a water body.

2.4. ASSIGNING COASTAL WATERS WITHIN THE RIVER BASIN DISTRICT

Article 3.1

"Coastal waters shall be identified and assigned to the nearest or most appropriate river basin district or districts."

- 3.4.1. The free exchange of substances from river basin districts to the open sea takes place in coastal waters. Coastal waters must be assigned to a River Basin District. This may involve the splitting of stretches of coastal water that might otherwise be considered as single water bodies.
- 2.4.2. When assigning a stretch of coastal water to a River Basin District the objective is to ensure that coastal waters are assigned to the closest possible or the most appropriate natural management unit and to minimise any unnecessary splitting of coastal stretches. To ensure consistency in the approach, the following principles should be applied:
 - Where possible, existing administrative boundaries could be used. Examples are, ecoregions defined within the Directive and regions defined in the Marine Conventions;
 - The boundaries between two adjacent types should be used wherever possible to minimise unnecessary splitting of the coastline;
 - In the general case, the coastline should be split at open coast areas rather than through natural management units such as bays or inlets. However, specific situations may exist where the splitting of natural units for management purposes can not be avoided.



Look out! Further details on assigning coastal stretches to River Basin Districts are given in the Guidance Document "Identification of River Basin Districts in Member States. Overview, criteria and current state of play" produced by working group 2.9.

2.4.3. When managing coastal water bodies it must be recognized that water bodies in different river basin districts may interact to affect water quality in adjacent water bodies or even further away. In this case, the management plans of both river basins should acknowledge the problem and work together to resolve any issues. Where possible the coastal water body should be assigned to the River Basin District most likely to influence its quality, particularly taking into account long-shore influences of any contaminants.

2.5. TERRITORIAL WATERS

Article 2. 1

"'Surface water' means inland waters, except groundwater; transitional and coastal waters, except in respect of chemical status for which it shall also include territorial waters."

- 2.5.1. The definition of surface waters includes territorial waters. The Directive requires the achievement of good surface water chemical status for all surface water up to 12 nautical miles seaward from the baseline from which territorial waters are measured (i.e. territorial waters).
- 2.5.2. However, Member States are only required to identify water bodies in coastal waters, not in territorial waters.

Article 2. 10

"Body of surface water' means a discrete and significant element of surface water such as a lake, a reservoir, a stream, river or canal, part of a stream, river or canal, a transitional water or a stretch of coastal water."

- 2.5.3. By protecting these inland surface waters, transitional waters, coastal waters and groundwaters, the Directive *contributes* to the protection of territorial and marine waters.
- 2.5.4. It is intended that the daughter directives that must be proposed by the Commission for substances on the Priority List by 20 November 2003 will clarify the compliance, assessment and reporting requirements relevant to the classification of good surface water chemical status.
- 2.5.5. One option for reporting any failures to achieve good surface water chemical status in territorial waters would be to identify territorial water bodies only where needed to delineate contiguous stretches of water in which the required environmental quality standards for good chemical status are not being met.

2.6. MARINE LAGOONS

- 2.6.1. Coastal lagoons may be either coastal waters or transitional waters, depending on whether the lagoon fits the definition of transitional waters in the Directive "in the vicinity of river mouths" and "substantially influenced by freshwater flows" (Article 2(6)).
- 2.6.2. All surface waters are covered by the Directive. The minimum size of lagoons to be covered by the Directive is here suggested to be the same as the minimum size of lakes. Within Annex II of the Directive, the smallest size of lakes included in System A is a surface area of 0.5 to 1 km². This must not be considered as an absolute value and Member States may wish to include lagoons smaller than 0.5 km², particularly if they are at risk of failing to meet good status or are at high status and require a high level of protection. Further information on significant water bodies is given in the horizontal Guidance on water bodies (WFD CIS Guidance Document No. 2).

2.7. WETLANDS



Look out! A horizontal Guidance paper (currently under preparation) deals with the role of wetlands in the WFD and should be referred to for more detailed discussion.

Article 1

"The purpose of this Directive is to establish a framework for the protection of inland surface waters, transitional waters, coastal waters and groundwater which:

(a) prevents further deterioration and protects and enhances the status of aquatic ecosystems, and with regard to their water needs, terrestrial ecosystems and wetlands directly dependent on aquatic ecosystems."

2.7.1. It is clear from Article 1 of the Directive that one of the primary objectives of the WFD is to protect and enhance aquatic ecosystems including wetlands directly dependent on aquatic ecosystems. The major strength of the WFD as a management tool is that these interdependencies are recognised, in contrast to previous water pollution control or nature conservation directives.



Look out! Although specific Guidance on marine wetlands is not covered within this Guidance Document, the importance of wetlands associated with coastal and transitional waters, in particular salt marshes, is recognised.

- 2.7.2. Wetland ecosystems are ecologically and functionally significant elements of the water environment, with potentially an important role to play in helping to achieve sustainable river basin management. The <u>Water Framework Directive</u> does not set environmental objectives for wetlands. However, wetlands that are dependent on groundwater bodies, form part of a surface water body, or are Protected Areas, will benefit from WFD obligations to protect and restore the status of water. Relevant definitions are developed in CIS horizontal Guidance Documents water bodies (<u>WFD CIS Guidance Document No. 2</u>) and further considered in the Guidance Document on wetlands (currently under preparation).
- 2.7.3. Pressures on wetlands (for example physical modification or pollution) can result in impacts on the ecological status of water bodies. Measures to manage such pressures may therefore need to be considered as part of river basin management plans, where they are necessary to meet the environmental objectives of the Directive.
- 2.7.4. Wetland creation and enhancement can in appropriate circumstances offer sustainable, cost-effective and socially acceptable mechanisms for helping to achieve the environmental objectives of the Directive. In particular, wetlands can help to abate pollution impacts, contribute to mitigating the effects of droughts and floods, help to achieve sustainable coastal management and to promote groundwater recharge. The relevance of wetlands within programmes of measures is examined further in a separate horizontal Guidance paper on wetlands (currently under preparation).

Section 3 – Guidance for Typology in Transitional and Coastal Waters.

This Section interprets the requirements of the WFD to define typology as one of the supporting factors in determining ecological status.

3.1. INTRODUCTION TO TYPOLOGY

Article 5(1).

"Each Member State shall ensure that for each river basin district or for the portion of an international river basin district falling within its territory:

- an analysis of its characteristics"...

..."is undertaken according to the technical specifications set out in Annexes II and III and that it is completed at the latest four years after the date of entry into force of this Directive."

- 3.1.1. Article 5 of the Directive requires Member States to carry out a characterisation of all water bodies. This exercise is referred to as typology. It is one of the first stages in the implementation of the WFD.
- 3.1.2. Annex II of the Directive gives instructions on how typology should be carried out and the obligatory and optional factors that can be used.
- 3.1.3. The purpose of typology is to enable type specific reference conditions to be established. These then become the anchor for classification systems. Typology has consequences for all subsequent operational aspects of the implementation of the Directive including monitoring, assessment and reporting.



Look out! Typology should be completed as soon as possible because all successive steps of Annexes II and V build on typology. In addition, the selection of types and sites for the draft register to form the intercalibration network is needed in 2003.

3.1.4. When carrying out typology Member States should focus on the overall purpose of the Directive outlined in Article 1; to establish a framework for the protection of both water quality and water resources preventing further deterioration and protecting and enhancing ecosystems. Typology is simply a tool to assist this process by comparing like with like.



Look out! The aim of typology is to produce as simple a physical typology as possible that is both ecologically relevant and practical to implement. It is recognised that a simple typology system needs to be complemented by more complex reference conditions that cover ranges of biological conditions.

3.1.5. The final typology should be submitted to the Commission in the form of GIS map(s) by 2004.

Annex II 1.1(vi)

"Member States shall submit to the Commission a map or maps (in a GIS format) of the geographical location of the types".

3.2. THE PROCESS OF TYPING

3.2.1. According to Annex II, Member States shall assign surface water bodies to one of the following categories: rivers, lakes, transitional, coastal, artificial or heavily modified surface water bodies. These categories must then be further divided into types.

Annex II 1.1(ii)

"For each surface water category, the relevant surface water bodies within the river basin district shall be differentiated according to type. These types are those defined using either 'system A' or 'system B'"

- 3.2.2. Water bodies within each surface water category are differentiated according to type using a system of typology as defined in Annex II of the Directive. Member States may choose to use either System A or System B.
- 3.2.3. If system A is used the type must first be assigned to an Ecoregion as shown in Map B of the Directive (Figure 3.1). In transitional waters the surface water type is then described according to mean annual salinity and mean tidal range. In coastal waters mean annual salinity and mean depth are used to describe the type. The COAST working group held the opinion that the class limits defined for the various descriptors by system A are not always ecologically relevant for the local environmental conditions.

Annex II 1.1(iv)

"If system B is used, Member States must achieve at least the same degree of differentiation as would be achieved using System A. Accordinly, the surface water bodies within the river basin district shall be differentiated into types using the values for the obligatory descriptors and such optional descriptors, or combinations of descriptors, as are required to ensure that type specific biological reference conditions can be reliably derived."

- 3.2.4. The Directive states that if Member States choose to use system B at least the same degree of differentiation must be achieved as if system A were used. System B uses a series of obligatory (e.g. tidal range and salinity) and optional factors (e.g. mean substratum composition, current velocity) in order to classify surface waters into types.
- 3.2.5. Most Member States have expressed the opinion that system B will be applied. This is because the differences in biological compositions and community structures normally depend on more descriptors than those in system A.

3.3. THE DEVELOPMENT OF TYPOLOGY GUIDANCE

- 3.3.1. The Directive does not prescribe a scientific methodology as to how Member States should type their surface waters.
- 3.3.2. The ecological approach to assessing the quality of Europe's transitional and coastal waters takes into account biological differences caused by land-ocean interactions and climatic zones. Therefore, the starting point for managing the scientific development of types of water bodies is a separation into broad ecoregions based on accepted marine biological provinces.
- 3.3.3. On the basis of the 'Obligatory Factors' in system B (latitude, longitude, tidal range and salinity), it is possible to split the maritime area into three basic Ecoregions/Ecoregion Complexes:
 - Atlantic/North Sea Ecoregion Complex comprises North Atlantic Ocean, North Sea, Norwegian Sea and the Barents Sea Ecoregions. A general physical description shows mostly full salinity regimes and moderate to higher hydrodynamic properties;
 - **Baltic Sea Ecoregion** with brackish waters and mostly low hydrodynamic properties;
 - **Mediterranean Sea Ecoregion** with euhaline waters and moderate hydrodynamic properties.
- 3.3.4. These Ecoregions are shown on Map B in the Directive (Figure 3.1).

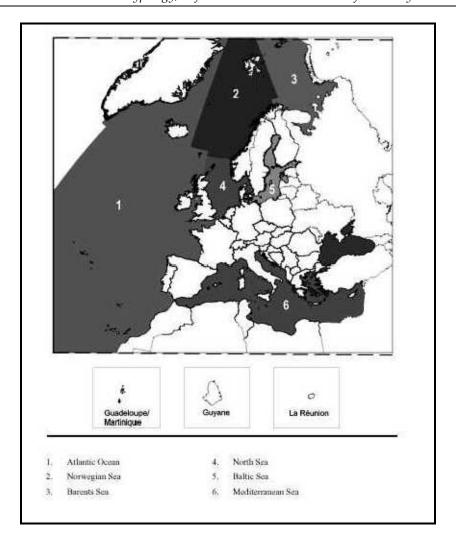


Figure 3.1. Map B from the Directive. System A: Ecoregions for transitional and coastal waters. The North-East Atlantic eco-region complex referred to in this Guidance Document includes the Atlantic Ocean, Norwegian Sea, Barents Sea and North Sea.

3.3.5. The Guidance was developed at three Ecoregion workshops by investigating:

- the common key optional factors within each Ecoregion;
- the order in which optional factors could be used to achieve the appropriate level of differentiation;
- the way in which the optional factors could be used.

3.4. COMMON FRAMEWORK FOR THE USE OF FACTORS FOR SYSTEM B

3.4.1. The factors listed in Annex II for coastal and transitional waters under System B are as follows:

Annex II 1.2.3. Transitional Waters

System B

Alternative	Physical and chemical factors that determine the characteristics of the
Characterisation	transitional water and hence the biological population structure and
	composition
Obligatory factors	latitude
	longitude
	tidal range
	salinity
Optional factors	depth
	current velocity
	wave exposure
	residence time
	mean water temperature
	mixing characteristics
	turbidity
	mean substratum composition
	shape
	water temperature range

Annex II 1.2.4. Coastal Waters

System B

Alternative	Physical and chemical factors that determine the characteristics of the
Characterisation	coastal water and hence the biological population structure and
	composition
Obligatory factors	latitude
	longitude
	tidal range
	salinity
Optional factors	current velocity
	wave exposure
	mean water temperature
	mixing characteristics
	turbidity
	retention time (of enclosed bays)
	mean substratum composition
	water temperature range

3.4.2. From the set of factors listed in Annex II of the Directive, Member States should use the obligatory factors followed by the optional factors that are most applicable to their own ecological situation.

- 3.4.3. It is suggested that a hierarchical approach is used for use of the optional factors when using System B.
 - First use obligatory factors
 - Latitude/Longitude Ecoregion (c.f. Annex 11 of the Directive, Map B) (Figure 3.1 above);
 - Tidal Range;
 - Salinity.
- 3.4.4. If ecological separation to define the type specific reference conditions can be achieved by using only the obligatory factors, the use of optional factors is unnecessary.
- 3.4.5. If ecological separation to define the type specific reference conditions according to types cannot be achieved by using only the obligatory factors, then optional factors should also be used.
- 3.4.6. In **transitional waters**, the optional factors may be used in the following order if possible:
 - Mixing;
 - Intertidal Area (as an integrator of depth, tidal range and shape);
 - Residence time;
 - Other factors until an ecologically relevant type of water body is achieved.
- 3.4.7. In **coastal waters**, the optional factors may be used in the following order if possible:
 - Wave exposure;
 - Depth (not in Annex II list);
 - Other factors until an ecologically relevant type of water body is achieved.



Look out! Even if only several factors are used to describe a type, it is suggested that Member States describe each water body using all factors in order to allow comparison of types between Member States. This will also aid the intercalibration exercise.

3.5. HOW COULD THE FACTORS BE USED?

- 3.5.1. Each factor has been split into several ranges on the basis of the ecological relevance across the three ecoregions.
- 3.5.2. Working within the agreed ranges will
 - ensure true comparability between Member States on types;
 - enable the identification of common types which could be used for intercalibration.



Look out! The Guidance was agreed on the understanding that:

- Member States may further split descriptors within these ranges if this is necessary to achieve an ecologically relevant type;
- Member States may aggregate descriptors within these ranges if there is no biological difference.

3.5.3. **Salinity**

In defining types the ranges of the broadly in line with system A of the Directive should be used.

freshwater < 0.5 (%)
oligohaline 0.5 to 5 - 6 (%)
mesohaline 5 - 6 to 18 - 20 (%)
polyhaline 18 - 20 to 30 (%)
euhaline >higher than 30 (%)

3.5.4. **Mean Spring Tidal Range** (astronomical)

micro tidal < 1 m meso tidal 1 m to 5 m macro tidal > 5 m

Tidal Range is irrelevant for the Baltic Sea and the Mediterranean Sea because they have negligible tides. These whole areas are therefore defined as microtidal.

3.5.5. Exposure (wave)

It has been agreed that a pan-European scale should be used.

Extremely exposed open coastlines which face into prevailing wind and

receive oceanic swell without any offshore breaks (such as islands or shallows) for more than 1000 km and where deep water is close to the shore (50 m depth contour within about 300 m).

Very exposed

open coasts which face into prevailing winds and receive oceanic swell without any offshore breaks such as islands, or shallows for at least several hundred kilometres. Shallow water less than 50 m is not within about 300 m of the shore. In some areas exposed sites may also be found

along open coasts facing away from prevailing winds but

where strong winds with a long fetch are frequent.

Exposed the prevailing wind is onshore although there is a degree

of shelter because of extensive shallow areas offshore, offshore obstructions, or a restricted (<90°) window to open water. These stretches of coast are not generally exposed to strong or regular swell. Coasts may also face away from prevailing winds if strong winds with a long fatch are from the strong transfer.

fetch are frequent.

Moderately exposed these sites generally include open coasts facing away from

prevailing winds and without a long fetch but where

strong winds can be frequent.

Sheltered at these sites there is a restricted fetch and/or open water

window. Coasts can face prevailing winds but with a short fetch e.g. 20 km or extensive shallow areas offshore or may

face away from the prevailing winds.

Very sheltered these sites are unlikely to have a fetch greater than 20 km

(the exception being through a narrow channel) and may face away from prevailing winds or have obstructions such

as reefs offshore or be fully enclosed.

3.5.6. **Depth**

 $\begin{array}{ll} \text{shallow} & < 30 \text{ m} \\ \text{intermediate} & 30 \text{ m to } 50 \text{ m} \\ \text{deep} & > 50 \text{ m} \end{array}$

3.5.7. **Mixing**

permanently fully mixed partially stratified permanently stratified

3.5.8. **Proportion of Intertidal Area**

small < 50% large > 50%

The intertidal area integrates other Annex II factors such as depth, tidal range, residence time and shape.

3.5.9. **Residence Time**

short days moderate weeks

long months to years

3.5.10. Substratum

hard (rock, boulders, cobble)

sand-gravel

mud

mixed sediments

In many cases different seabed substrata will occur within one water body type. The dominant substratum should be selected.

3.5.11. Current Velocity

weak <1 knot

moderate 1 knot to 3 knots

strong >3 knots

Average current velocities should be used from measurements, tidal atlases or modelling. Current velocities throughout the Mediterranean Sea are expected to be <1 knot. Member States may further divide this class into <0.5 knots and 0.5 – 1 knot.

3.5.12. Duration of Ice Coverage

irregular

short < 90 days medium 90 to 150 days long > 150 days

In parts of the Baltic Sea ice coverage has an important influence on the ecosystem. It was the expert's advice to include this factor in the set of optional descriptors.

Section 4 – Guidance on the Development of Biological Reference Conditions for Coastal and Transitional Waters.

This Section of the Guidance explains the concepts of biological reference conditions and presents a way to use these concepts in practice.

4.1. INTRODUCTION

- 4.1.1. The reference condition is a description of the biological quality elements that exist, or would exist, at high status. That is, with no, or very minor disturbance from human activities. The objective of setting reference condition standards is to enable the assessment of ecological quality against these standards.
- 4.1.2. Within the Directive, reference conditions are described as follows:

Annex II 1.3 (i)

"Type specific biological reference conditions shall be established, representing the values of the biological quality elements" ... "for that surface water body type at high ecological status".

4.1.3. In defining biological reference conditions, criteria for the physico-chemical and hydromorphological quality elements at high status must also be established. The reference condition is a description of the **biological** quality elements only. High **ecological status** incorporates the biological, physico-chemical and hydromorphological elements.

Annex II 1.3 (i)

"For each surface water body type"....."type-specific hydromorphological and physicochemical conditions shall be established representing the values of the hydromorphological and physico chemical elements"....."for that surface water body type at high ecological status".

- 4.1.4. 'Type specific' means that reference conditions are specific to a type as described under Annex II, System A or B (Section 3.2.).
- 4.1.5. It is recognised that some Member States may have few or no water bodies at high status and may need to use reference conditions established in another Member State for the same type.
- 4.1.6. Pressures such as diffuse pollution and land-use patterns are indirect pressures that Member States are required to control under the WFD. However, it is

unrealistic to base reference conditions upon historic landscapes that no longer exist in modern Europe.

4.1.7. High status provides the direction, not the target, for restoration.

Article 4.1 a (ii)

"Member States shall protect, enhance and restore all bodies of surface water" with the aim of achieving good surface water status at the latest 15 years after the date of entry into force of this Directive."

4.1.8. Qualitative and quantitative aspects of reference conditions should be published as part of the River Basin Management Plan and be available to the public.

Annex VII, A 1.1.

"River basin management plans shall cover the following elements:

1.1. ...for surface waters....identification of reference conditions for the surface water body types;"

4.2. REFERENCE CONDITIONS AND THE RANGE OF NATURAL VARIATION

4.2.1. Reference conditions must summarise the range of possibilities and values for the biological quality elements over periods of time and across the geographical extent of the type. The reference conditions represent part of nature's continuum and must reflect natural variability (Figure 4.1).



Look out! Reference conditions are type specific, and therefore the typology must lead to the reliable derivation of biological reference conditions.

4.2.2. Because reference conditions must incorporate natural variability, in most instances they will be expressed as ranges. Reference conditions should be derived with a view to distinguishing between very minor, slight, and moderate disturbance. 'Very minor' disturbance could be defined as just detectable in the sense that the disturbance is more likely to be anthropogenic than not. Slight disturbance could be defined as anthropogenic at a prescribed level of confidence.

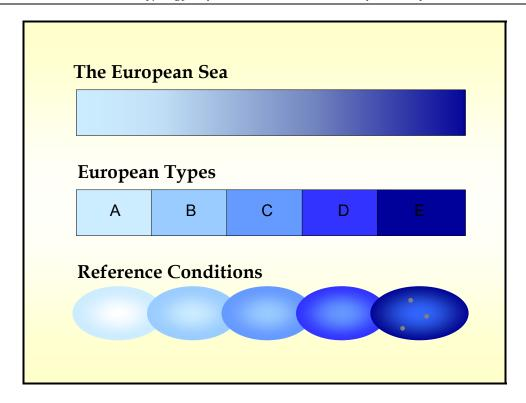


Figure 4.1. The relationship between all the seas in Europe (the European Sea), typology and type-specific reference conditions. The European sea is a continuum. Typology falsely compartmentalises this continuum into a number of physical types. The reference conditions for a specific water body type must then describe all possible natural variation within that type. In type E, sites are shown. This shows how sites within a type may be used to establish the natural variability within the type.

4.2.3. It is likely that the natural variability of a quality element within a type may be as large as the natural variability between types. Member States should adopt the spirit of the Directive and attempt to minimise variability by making valid comparisons between biological communities (i.e. compare 'like with like' by selecting comparable parts of the biological communities with the comparable part of the reference condition).

4.3. THE RELATIONSHIP BETWEEN REFERENCE CONDITIONS, HIGH STATUS AND THE ECOLOGICAL QUALITY RATIO

4.3.1. Type specific reference conditions are to be established for the **biological** quality elements for that type of surface water at high status. **Reference conditions are a description of the biological quality elements at high status.**

Annex V 1.4.1. (ii)

"the results of the (classification) systems"..."shall be expressed as ecological quality ratios for the purposes of classification of ecological status. These ratios shall represent the relationship between the values of the biological parameters observed for a given body of surface water and the values for these parameters in the reference conditions applicable to that body. The ratio shall be expressed as a numerical value between zero and one, with high ecological status represented by values close to one and bad ecological status by values close to zero."

- 4.3.2. The description of the biological reference conditions must permit the comparison of monitoring results with the reference conditions in order to derive an Ecological Quality Ratio (EQR). The values of the EQR set for each status class must mean that the water body meets the normative definition for that status class given in Annex V Table 1.2. and each biological quality element meets the relevant definition in Annex V Tables 1.2.3. or 1.2.4. The EQRs must be defined in such a way that allows the comparison of high status sites between Member States.
- 4.3.4. The EQR is not necessarily a simple ratio of two numbers but 'represents the relationship between the values of the biological parameters' in a given water body.
- 4.3.5. The EQR expresses the relationship between observed values and reference condition values. Its numerical value lies between 0 and 1. At high status, the reference condition may be regarded as an optimum where the EQR is close to, and including one.
- 4.3.6. Outside the reference condition range, the method of conversion of measurements to a numerical EQR will depend on the quality element and on classification schemes within individual Member States.

4.4. BIOLOGICAL QUALITY ELEMENTS REQUIRING REFERENCE CONDITIONS

4.4.1. Reference conditions should be described according to the definitions of the biological quality elements at high status in Annex V Table 1.2.3 and Table 1.2.4.

Definitions of the biological elements at high status in transitional waters taken from Annex V Table 1.2.3.

Element	High Status		
Biological Quality Elements			
Phytoplankton	The composition and abundance of the phytoplanktonic taxa are consistent		
	with undisturbed conditions.		
	The average phytoplankton biomass is consistent with the type-specific		
	physico-chemical conditions and is not such as to significantly alter the type-		
	specific transparency conditions.		
	Planktonic blooms occur at a frequency and intensity which is consistent with		
	the type specific physico-chemical conditions.		
Macroalgae	The composition of macroalgal taxa is consistent with undisturbed conditions.		
	There are no detectable changes in macroalgal cover due to anthropogenic		
	activities.		
Angiosperms	The taxonomic composition corresponds totally or nearly totally to		
	undisturbed conditions.		
	There are no detectable changes in angiosperm abundance due to		
	anthropogenic activities		
Benthic	The level of diversity and abundance of invertebrate taxa is within the range		
Invertebrate	normally associated with undisturbed conditions.		
Fauna	All the disturbance-sensitive taxa associated with undisturbed conditions are		
	present.		
Fish Fauna	Species composition and abundance is consistent with undisturbed conditions.		

Definitions of the biological elements at high status in coastal waters taken from Annex V Table 1.2.4.

Element	High Status		
Biological Quali	Biological Quality Elements		
Phytoplankton	The composition and abundance of the phytoplanktonic taxa are consistent with undisturbed conditions.		
	The average phytoplankton biomass is consistent with the type-specific physico-chemical conditions and is not such as to significantly alter the type-specific transparency conditions.		
	Planktonic blooms occur at a frequency and intensity which is consistent with the type specific physico-chemical conditions.		
Macroalgae and Angiosperms	All disturbance-sensitive macroalgal and angiosperm taxa associated with undisturbed conditions are present.		
	The levels of macroalgal cover and angiosperm abundance are consistent with undisturbed conditions.		
Benthic	The level of diversity and abundance of invertebrate taxa is within the range		
Invertebrate	normally associated with undisturbed conditions.		
Fauna	All the disturbance-sensitive taxa associated with undisturbed conditions are present.		

4.4.2. There is an urgent need to collect new data to ensure that reference conditions which incorporate natural variability can be derived. The development of reference conditions is likely to be an iterative process until adequate data sets are available. This urgent need is reflected in Annex V 1.3.1. The impact assessment has to be completed by 2004 and reference conditions will be required in order to undertake the intercalibration exercise.

Annex V 1.3.1

"Member States shall establish surveillance monitoring programmes to provide information for:

- supplementing and validating the impact assessment procedure detailed in Annex II."



Look out! It is likely that the complete descriptions of reference conditions for transitional and coastal waters will not be possible at this stage as there are few or no data for some of the biological quality elements.

4.5. METHODS FOR DETERMINING REFERENCE CONDITIONS

4.5.1 The WFD identifies four options for deriving reference conditions.

Annex II, 1.3 (iii)

Reference conditions may be "either spatially based or based on modelling, or may be derived using a combination of these methods. Where it is not possible to use these methods, Member States may use expert judgement to establish such conditions."



Look out! A hierarchical approach for defining reference conditions is suggested using the various methods in the following order:

- 1. An existing undisturbed site or a site with only very minor disturbance; or
- 2. historical data and information; or
- 3. models; or
- 4. expert judgement.
- 4.5.2. Models are generally not well developed or validated for the marine environment and given the problems with using historical data, the reference network of high status sites is the preferred approach for deriving reference conditions for transitional and coastal waters.

Spatial Data

4.5.3. With regard to spatial data, Annex II, 1.3 (iv) states that:

Annex II 1.3 (iv)

"Member States shall develop a reference network for each surface water body type. The network shall contain a sufficient number of sites of high status to provide a sufficient level of confidence about the values for the reference conditions, given the variability in the values of the quality elements corresponding to high ecological status for that surface water body type".

- 4.5.4. Where a site with 'very minor disturbance' is used to derive reference conditions it should be validated to ensure that it meets the definitions of high status given in Annex V.
- 4.5.5. It may be possible to use a site to derive biological reference conditions for a biological quality element, even though not all other quality elements at the site are at high status. In this case it must be demonstrated that this biological quality element is not disturbed.
- 4.5.6. A site with hydromorphological modification may be used to derive biological reference conditions for the quality elements which are not disturbed by the modification (e.g. a slipway or a small jetty will not disturb the phytoplankton community). Although this water body as a whole may not qualify for high status, given the hydromorphological modification, it may be possible to derive biological reference conditions from this site.



Look out! At present there are no reference networks of high status sites for coastal and transitional waters. In addition, there are few reliable models for predicting marine biological communities. The few existing tools which are in existence have generally not been tested outside individual Member States.

Historical data and information

- 4.5.7. It may be possible to use historical information to derive reference conditions if the historical data are of assured quality. If reference conditions are derived from historical conditions, these should be based upon the condition of water bodies at times of no or very minor anthropogenic influence. No single date can be used to determine the reference conditions, for example, in urbanised estuaries a historical period of low nutrient inputs from agriculture may have corresponded to high industrial discharges and the release of untreated sewage.
- 4.5.8. A site at which there are historic pressures may still be used to derive biological reference conditions if the pressures are not causing current ecological disturbance to that quality element.

Modelling

4.5.9. A number of different modelling techniques may be used to derive reference conditions.

Annex V 1.3 (v)

"Type-specific biological reference conditions based on modelling may be derived using either predictive models or hindcasting methods. The methods shall use historical, palaeological and other available data and shall provide a sufficient level of confidence about the values for the reference conditions to ensure that the conditions so derived are consistent and valid for each surface water body type."

Expert Judgement

4.5.10. It is emphasised that expert judgement is required with all the above techniques: for example, use of historical data will require expert judgement in deciding which data are appropriate. In addition, robust predictive models can only be developed using data plus expert judgement. In the early stages of implementation of the Directive, expert judgement will be used alongside the development of classification tools outlined in Section 6 to derive reference conditions consistent with the normative definitions.

4.6. THE SELECTION OF A REFERENCE NETWORK OF HIGH STATUS SITES

- 4.6.1. The Directive requires Member States to establish a reference network of high status sites.
- 4.6.2. A possible starting point for this process is to screen for unimpacted areas using pressure criteria. It is clear that pressure criteria alone cannot be used to define high status areas because something which would be a minor pressure in one water body e.g. a sewage works of 250 population equivalent discharging to the Atlantic Ocean may have a significant impact if discharged to a small lagoon with poor water exchange. However, screening for areas with a lack of pressures is a useful starting point in identifying a reference network of high status sites.
- 4.6.3. The screening process starts with the identification of areas with no or very minor morphological changes. These areas can be identified from examining sea charts and from obtaining licensing information on the disposal of dredged material, extraction of oil, gas, aggregates or other marine resources. More information would be required to ensure that these areas are not subject to a fishing pressure which would constitute more than a 'very minor disturbance'.
- 4.6.4. The next step is to identify areas of no or very minor pressures from land based activity (i.e. areas which have no or low intensity agricultural practises and no or few point sources of pollution).



Look out! A German screening tool for identifying significant pressures and evaluating their impacts is included in <u>WFD CIS Guidance</u> <u>Document No. 3</u> – Analysis of pressures and impacts (Section 4.2)

4.6.5. A detailed examination of the biological status of these areas is required alongside expert judgement to establish if these sites are at high status. In many cases it may be unacceptable to base reference conditions on current land management practice.

4.7. EXCLUSION OF QUALITY ELEMENTS WITH HIGH NATURAL VARIABILITY

Annex II 1.3 (vi)

"Where it is not possible to establish reliable type-specific reference conditions for a quality element in a surface water body type due to high degrees of natural variability in that element, not just as a result of seasonal variations, then that element may be excluded from the assessment of ecological status for that surface water type. In such circumstances Member States shall state the reasons for this exclusion in the river basin management plan".

- 4.7.1. The WFD allows Member States to exclude a quality element from the assessment of ecological status if its natural variability, other than seasonal, is too high to allow the derivation of reliable reference conditions. In this case reference conditions need not be formulated but the reason for the exclusion along with supporting evidence must be stated in the river basin management plan.
- 4.7.2. No specific guidance is given within the Directive on the level of natural variability that justifies such exclusion. It is recommended that sufficient reason for exclusion may exist if the range of natural variability within a type overlaps with the range expected in disturbed conditions resulting in a high risk of misclassification.
- 4.7.3. When formulating reference conditions it is important to express natural variability as explicitly as possible (e.g. the specific seasonal (spring or summer) range of phytoplankton biomass).

4.8. REFERENCE CONDITIONS AND OTHER SIGNIFICANT ANTHROPOGENIC IMPACTS

Non-indigenous species

4.8.1. The biological quality of water bodies may be impacted by pressures such as the introduction of non-indigenous species or disease-causing organisms. The WFD

does not identify them explicitly as pressures but includes them as "other significant anthropogenic impacts" (Annex II 1.4.). Such pressures may affect some biological quality elements and must be taken into account when deriving reference conditions.

4.8.2. The mere presence of a non-indigenous species in a water body of high status is acceptable if it does not unduly influence the overall structure and function of the ecosystem and if the normative definitions of high status are not compromised.

Fishing

4.8.3. Where a fishing operation constitutes more than 'a very minor disturbance' on one or more of the biological quality elements, that water body cannot be considered to be at high status (e.g. benthic trawling has a direct impact on the benthic invertebrate fauna). In addition, fishing activities may compromise high hydromorphological status in transitional or coastal waters.

Definitions of the hydromorphological elements at high status in transitional waters taken from Annex V Table 1.2.3.

Element	High Status	
Hydromorphological Quality Elements		
Morphological	Depth variation, substrate conditions and both the structure and condition of the intertidal zones correspond totally or nearly totally to undisturbed conditions.	

Definitions of the hydromorphological elements at high status in coastal waters taken from Annex V Table 1.2.4.

Element	High Status	
Hydromorphological Quality Elements		
Morphological	Depth variation, structure and substrate of the coastal bed conditions and	
	both the structure and condition of the intertidal zones correspond totally	
	or nearly totally to undisturbed conditions.	

4.8.4. The specification for fish fauna in transitional waters at good status includes impacts due to the physico-chemical or hydromorphological quality elements but does not explicitly include the effects of fishing. Therefore a water body within which fishing takes place can be considered to be at good status if the effects of, for example benthic trawling, lead only to slight disturbance of the quality elements from high status.

Annex V 1.2.3.

Description of fish fauna at high status

"Species composition and abundance is consistent with undisturbed conditions".

Description of fish fauna at good status

"The abundance of the disturbance-sensitive (fish) species shows slight signs of distortion from type specific conditions attributable to anthropogenic impacts on physico-chemical or hydromorphological quality elements".

4.9. UPDATING REFERENCE CONDITIONS

- 4.9.1. Reference conditions are not permanent. Climate, land cover and marine ecosystems vary naturally over many periods relevant to the WFD. Every six years from 2013, Member States must review the characterisation of water bodies, including reference conditions.
- 4.9.2. Reference conditions must therefore be formulated so as to include natural variability over a period of at least six years, and other factors directly out of the control of Member States. It is accepted that many of these variables are not fully understood in the marine environment.
- 4.9.3. Over the forthcoming years as understanding increases it may be possible to develop sound predictive models, thus reducing the degree of expert judgement in the process.

4.10. REFERENCE CONDITIONS / HIGH STATUS STUDIES

- 4.10.1. Through the COAST working group, a number of Member States completed reference condition pilot studies for areas which may be in high status. It cannot be confirmed that these areas are in high status until classification tools are developed and the intercalibration exercise has been completed. Some Members States with no sites considered to be at high status completed 'best of type' studies for types that may be in good or moderate status.
- 4.10.2. The papers were discussed by the working group and the main lessons learnt through the exercise are listed below:
 - ➤ It is likely that there will be very few sites across the whole of Europe at high status because of human pressures and impacts.
 - ➤ The IMPRESS Guidance Document gives guidance on what constitutes a specific pollutant (WFD CIS Guidance Document No. 3). This Guidance will need to be tested to see if the strict requirements for specific pollutants discount sites which are **biologically** in high status.
 - In the marine environment there is a lack of biological and chemical data for high status sites as the focus for monitoring programmes has historically been centred on polluted areas.

- ➤ At present Member States do not have a full set of data for each quality element. This is particularly true for macroalgae, angiosperms and fish. It is clear that additional studies may be required in order to derive reference conditions.
- ➤ Where possible reference conditions should be quantitative rather than qualitative. However it is appreciated that this may not be possible initially, if at all, for all quality elements.
- At least in the short term, expert judgement is essential because of the lack of good data sets. Over the forthcoming years as understanding increases it may be possible to develop sound predictive models, thus reducing the degree of expert judgement.
- 4.10.3. A table can be found in Annex C which lists the pilot studies that were carried out by various Member States.

Section 5 - General Guidance on the Classification of Ecological Status within Transitional and Coastal Waters.

This Section of the Guidance introduces the principles underlying classification and the requirements of classification tools and schemes for the purposes of the WFD.

5.1. Introduction to Classification

- 5.1.1. The WFD requires Member States to assess the ecological status of water bodies and then ensure that the appropriate environmental objectives are set for these water bodies through the river basin management process.
- 5.1.2. At present, there are a limited number of coastal and transitional water classification schemes in Europe. None of the existing schemes meet all the requirements of the WFD. Existing classification schemes do not generally include all of the quality elements given in Annex V 1.2.3 and 1.2.4. Each of the existing schemes has different strengths and weaknesses in relation to WFD implementation.



Look out!

A **classification scheme** is what is used for the overall classification and includes a measure of all appropriate quality elements.

Classification tools are used for assessing the status of each individual quality element against high status.

- 5.1.3. WFD classification schemes and tools must assess status against the biological reference conditions.
- 5.1.4. The classification of ecological status is based upon the status of the biological, hydromorphological and physico-chemical quality elements (Figure 5.1). The quality elements to be included in classification are listed in Annex V 1.1.3. and 1.1.4. The hydromorphological and physico-chemical elements are also referred to as the supporting elements.

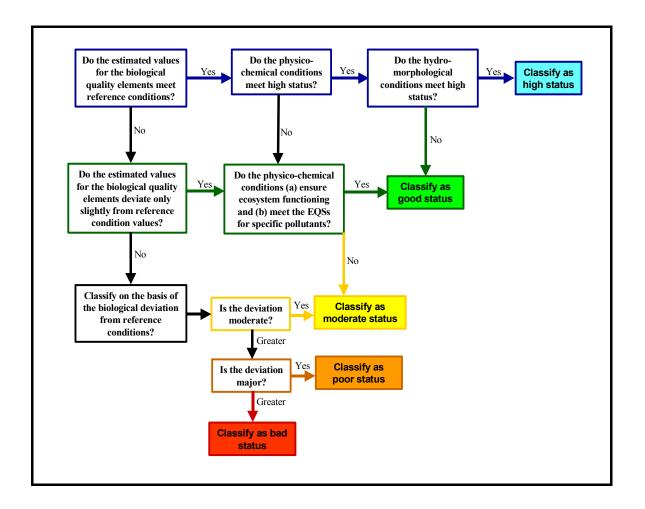


Figure 5.1. Indication of the relative roles of biological, hydromorphological and physico-chemical quality elements in ecological status classification according to the normative definitions in Annex V 1.2. A more detailed understanding of the role of physico-chemical parameters in the classification of the ecological status will be developed in specific Guidance on this issue during 2003.

Annex V 1.1.3. Transitional Waters Biological elements

• Composition, abundance and biomass of phytoplankton

- Composition and abundance of other aquatic flora
- Composition and abundance of benthic invertebrate fauna
- Composition and abundance of fish fauna

Annex V 1.1.4. Coastal Waters

- Composition, abundance and biomass of phytoplankton
- Composition and abundance of other aquatic flora
- Composition and abundance of benthic invertebrate fauna

Hydromorphological elements supporting the biological elements:

Morphological conditions:	Morphological conditions:
• depth variation	• depth variation
• quantity, structure and substrate of the bed	• structure and substrate of the coastal bed
• structure of the inter-tidal zone	• structure of the inter-tidal zone
Tidal regime:	Tidal regime:
• freshwater flow	• direction of dominant currents
• wave exposure	• wave exposure

Chemical and physio-chemical elements supporting the biological elements:

1 7	
General:	General:
• Transparency	Transparency
• Thermal conditions	• Thermal conditions
• Salinity	• Salinity
Oxygenation conditions	Oxygenation conditions
• Nutrient conditions	• Nutrient conditions
Specific Pollutants:	Specific Pollutants:
Pollution by all priority substances identified as being discharged into the body of water	 Pollution by all priority substances identified as being discharged into the body of water
Pollution of other substances identified as being	Pollution of other substances identified as
discharged in significant quantities into the body of	being discharged in significant quantities into
water.	the body of water.

5.2. ECOLOGICAL STATUS CLASSES AND THE ECOLOGICAL QUALITY RATIO

5.2.1. Definitions of the five ecological status classes are given in Annex V Table 1.2. These are referred to as the **normative definitions**.

Annex V Table 1.2. General definition for rivers, lakes, transitional waters and coastal waters

High status

"There are no, or only very minor, anthropogenic alterations to the values of the physicochemical and hydromorphological quality elements for the surface water body type from those normally associated with that type under undisturbed conditions.

The values of the biological quality elements for the surface water body reflect those normally associated with that type under undisturbed conditions, and show no, or only very minor, evidence of distortion.

These are the type specific conditions and communities."

Good status

"The values of the biological quality elements for the surface water body type show low levels of distortion resulting from human activity, but deviate only slightly from those normally associated with the surface water body type under undisturbed conditions."

Moderate status

"The values of the biological quality elements for the surface water body type deviate moderately from those normally associated with the surface water body type under undisturbed conditions. The values show moderate signs of distortion resulting from human activity and are significantly more disturbed than under conditions of good status."

Poor status

"Water showing evidence of major alterations to the values of the biological quality elements for the surface water body type and in which the relevant biological communities deviate substantially from those normally associated with the surface water body type under undisturbed conditions, shall be classified as poor."

Bad status

"Water showing evidence of severe alterations to the values of the biological quality elements for the surface water body type and in which large portions of the relevant biological communities normally associated with the surface water body type under undisturbed conditions are absent, shall be classified as bad."

5.2.2. The observed results from the monitoring of the biological quality elements should be compared against the reference conditions for that type and expressed as an Ecological Quality Ratio (Figure 5.2).

Annex V, 1.4.1 (ii)

"In order to ensure comparability of such monitoring systems, the results of the systems operated by each Member State shall be expressed as ecological quality ratios for the purposes of classification of ecological status. These ratios shall represent the relationship between the values of the biological parameters observed for a given body of surface water and the values for these parameters in the reference conditions applicable to that body. The ratio shall be expressed as a numerical value between zero and one, with high ecological status represented by values close to one and bad ecological status by values close to zero."

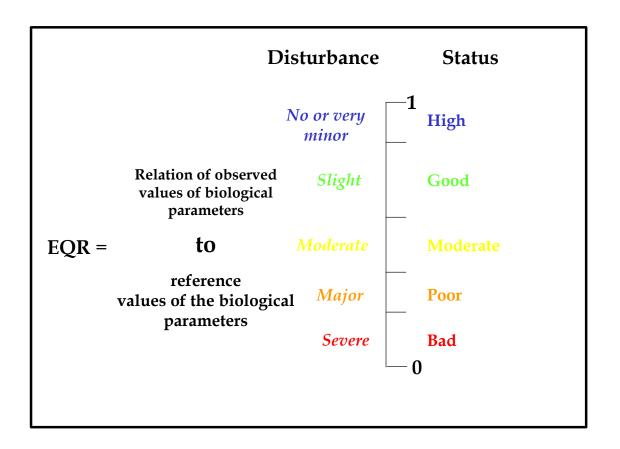


Figure 5.2. Suggested Ecological Quality Ratio according to Annex V, 1.4.1. The size of the bands differ because the boundaries between classes must align with the normative definitions, not a simple percentage. Note that all the deviations are measured from the reference condition.

5.2.3. A most critical issue in implementing the WFD will be setting the borders between the high, good and moderate classes, as this determines whether management action is necessary.

Annex V 1.4.1.(iii)

"The value for the boundary between the classes of high and good status, and the value for the boundary between good and moderate status shall be established through the intercalibration exercise..."



Look out! The borders between high and good status and good and moderate status will be set as part of the Intercalibration exercise to be carried out by the Member States. The role of the Commission is to facilitate the information exchange between the Member States. More information on intercalibration can be found in the Intercalibration Guidance (WFD CIS Guidance Document No. 6).

- 5.2.4. Definitions are given for each of the quality elements at high, good and moderate status in Annex V Tables 1.2.3 and 1.2.4. These definitions can therefore be used to help determine whether a quality element is affected by very minor, slight or moderate anthropogenic influences. The preliminary description of high and good ecological status will, to a large extent, have to rely on existing monitoring data and pressure information in combination with risk assessments. It will be extremely difficult to define the difference between very minor and slight disturbance before the results of monitoring programmes are available.
- 5.2.5. Environmental objectives are set for water bodies as laid out in Article 4 of the Directive. These are summarised below:

Article 4(1)(a)(i) No Deterioration

"... to prevent deterioration of the status of all bodies of surface water..."

Article 4(1)(a)(ii) Good Status - Default Objective

"Member States shall protect, enhance and restore all bodies of surface water"..." with the aim of achieving good surface water status at the latest 15 years after the date of entry into force of this Directive..."

Article 4(1)(a)(iii) Good Ecological Potential

"Member states shall protect and enhance all artificial and heavily modified bodies of water, with the aim of achieving good ecological potential and good surface water chemical status at the latest 15 years from the date of entry into force of this Directive...."

Article 4(1)(c) Protected Areas

"for protected areas

Member States shall achieve compliance with any standards and objectives at the latest 15 years after the date of entry into force of the Directive, unless otherwise specified in the Community legislation under which the individual protected areas have been established."

Article 4(4) Good Status with an Extended Deadline Derogation

"The deadlines"..." may be extended for the purposes of phased achieved of the objectives for bodies of water, provided that no further deterioration occurs in the status of the affected body of water when all of the following conditions are met..."

Article 4(5) Less Stringent Environmental Objectives Derogation

"Member States shall aim to achieve less stringent environmental objectives"..."when they are so affected by human activity"..."or their natural condition is such that the achievement of these objectives would be infeasible or disproportionately expensive and all of the following objectives are met..."

5.2.6. The results of classification will be used alongside the requirements of Annex II to evaluate the risk of a water body failing its objectives (Figure 5.3).

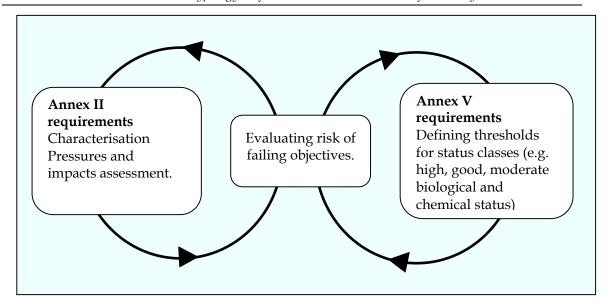


Figure 5.3. The iterative evaluation of the risk of failing objectives.

5.3. Basic Principles Underpinning Classification

Precautionary Principle

Preamble (11)

As set out in Article 174 of the Treaty, the Community policy on the environment is to contribute to pursuit of the objectives of preserving, protecting and improving the quality of the environment, in prudent and rational utilisation of natural resources, and to be based on the precautionary principle and on the principles that preventive action should be taken, environmental damage should, as a priority, be rectified at source and that the polluter should pay.

5.3.1. The EC Treaty sets out the general principles of environmental policy including the precautionary principle. The precautionary principle underpins all environmental legislation.

One Out, All Out Principle

5.3.2. The classification scheme must apply the one-out all-out principle. This means that the ecological status of the water body equates to the lower status of either the biological quality elements or the physico- chemical elements

Annex V 1.4.2.(i)

"For surface water categories, the ecological status classification for the body of water shall be represented by the lower of the values for the biological and physico-chemical monitoring results for the relevant quality elements classified".

5.4. QUALITY ASSURANCE AND EXPERT JUDGEMENT

- 5.4.1. The sources of uncertainty in the classification of ecological status fall into the following categories:
 - ➤ Natural Spatial Variability Within each water body there will be spatial heterogeneity in the microhabitats. This means that, for example, taxonomic richness and composition or the concentration of a contaminant within sediments can vary within the sampling location;
 - ➤ **Natural Temporal Variability** The taxa present or contaminant in biota at a site will vary naturally over time;
 - ➤ **Biological Sampling and Analytical Errors.** When e.g. sorting the material in a new macro invertebrate sample and identifying the taxa, some taxa may be missed or misidentified;
 - ➤ Chemical Sampling and Analytical Errors. For chemical quality elements the errors associated with different analytical techniques may vary for the same substance.
- 5.4.2. Any of these errors or variability may lead to misclassification.
- 5.4.3. Confidence in the overall classification requires confidence in the
 - sampling process;
 - analysis; and
 - classification.

The Directive gives a clear message on the importance of quality assurance at all stages in the classification process.

Sampling and Analysis

5.4.4. In recognition that different sampling methods and analysis can produce incomparable results, the Directive also specifies the use of ISO/CEN standards, or other national or international standards, where available.

Annex V 1.3.6. Standards for the Monitoring of Quality Elements

"Methods used for the monitoring of type parameters shall conform to the international standards listed below or such other national or international standards which will ensure the provision of data of an equivalent scientific quality and comparability."

5.4.5. To date there are few ISO/CEN standards applicable to the marine environment. However, there is a wealth of international standards, monitoring methods and guidelines available that have been developed by the marine conventions (OSPAR, HELCOM, AMAP, UNEPMAP), or ICES. More information on this is given in the <a href="https://www.weigh.com/weigh.center.cente

- 5.4.6. Quality assurance systems are well developed for some of the marine chemistry determinands through the QUASIMEME Scheme, though not all of the WFD priority substances are covered at present.
- 5.4.7. BEQUALM is a Europe wide scheme for quality assurance in marine biological effects measurement. The scope of this scheme is being developed further.



Look out! Given the difficulties and expense involved in sampling the marine environment, Member States need to ensure excellent quality assurance and control throughout the sampling and analysis process.

Expert Judgement

5.4.8. In addition to good quality assurance in sampling and analysis, expert judgement will be extremely important in the development of classification tools and in the preliminary 2004 assessment (Figure 5.4).

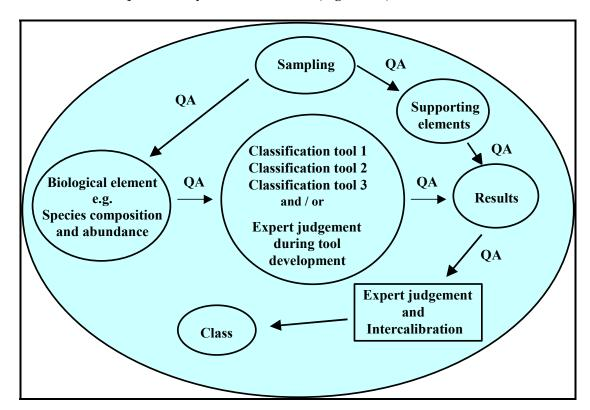


Figure 5.4. The importance of quality assurance and the use of expert judgement through the whole classification process.

Annex V 1.3.4 Frequency of Monitoring

"Frequencies shall be chosen to achieve an acceptable level of confidence and precision. Estimates of confidence and precision attained by the monitoring system shall be stated in the river basin management plan."

- 5.4.9. In order to quantify the level of confidence, the errors associated with each classification method must be quantified. For some of the biological quality elements there is no or little information on spatial or temporal variability.
- 5.4.10. Until there is a better understanding of spatial and temporal variability in the marine environment along with adequate marine biological quality control schemes, expert judgement will play an important role in classification.

5.5. CLASSIFICATION OF THE BIOLOGICAL QUALITY ELEMENTS

Phytoplankton

- 5.5.1. The classification of phytoplankton in transitional and coastal waters must be based upon:
 - composition
 - abundance
 - biomass.

The Directive also mentions transparency conditions and frequency and intensity of blooms.

5.5.2. The WFD presents definitions of phytoplankton at high, good and moderate status.

Transitional Waters Annex V, 1.2.3.

High status	Good status	Moderate Status
The composition and abundance	There are slight changes in the	The composition and abundance
of the phytoplanktonic taxa are	composition and abundance of	of phytoplanktonic taxa differ
consistent with undisturbed conditions.	phytoplanktonic taxa.	moderately from type specific conditions.
	There are slight changes in	
The average phytoplankton	biomass compared to the type-	Biomass is moderately disturbed
biomass is consistent with the	specific conditions. Such changes	and may be such as to produce a
type-specific physico-chemical	do not indicate any accelerated	significant undesirable
conditions and is not such as to	growth of algae resulting in	disturbance in the condition of
significantly alter the type specific	undesirable disturbance to the	other biological quality elements.
transparency conditions.	balance of organisms present in	
DI 10 111	the water body or to the physico-	A moderate increase in the
Planktonic blooms occur at a	chemical quality of the water.	frequency and intensity of
frequency and intensity which is	A 1: 1 .:	planktonic blooms may occur.
consistent with the type specific	A slight increase in the frequency	Persistent blooms may occur
physicochemical conditions.	and intensity of the type specific planktonic blooms may occur.	during summer months.

Coastal Waters Annex V, 1.2.4.

High status	Good status	Moderate Status
The composition and abundance of the phytoplanktonic taxa are consistent with undisturbed	The composition and abundance of planktonic taxa show slight	The composition and abundance of phytoplanktonic taxa show
conditions.	signs of disturbance.	signs of moderate disturbance. Algal biomass is substantially
The average phytoplankton	There are slight changes in biomass compared to the type-	outside the range associated with
biomass is consistent with the type-specific physico-chemical	specific conditions. Such changes do not indicate any accelerated	type-specific conditions, and is such as to impact upon other
conditions and is not such as to significantly alter the type specific	growth of algae resulting in undesirable disturbance to the	biological quality elements.
transparency conditions.	balance of organisms present in the water body or to the quality of	A moderate increase in the frequency and intensity of
Planktonic blooms occur at a frequency and intensity which is	the water.	planktonic blooms may occur. Persistent blooms may occur
consistent with the type specific physico-chemical conditions.	A slight increase in the frequency and intensity of the type specific planktonic blooms may occur.	during summer months.

Other aquatic flora:

- 5.5.3. The classification of aquatic fauna in transitional and coastal waters must be based upon:
 - composition
 - abundance.

The Directive also mentions the presence and absence of disturbance sensitive taxa.

- 5.5.4. The Directive separates transitional and coastal waters for plants.
- 5.5.5. The WFD presents separate normative definitions for macroalgae and angiosperms at high, good and moderate status in transitional waters.

Annex V, 1.2.3.

High status	Good status	Moderate status
Macroalgae:		
The composition of macroalgal taxa is consistent with undisturbed conditions. There are no detectable changes in	There are slight changes in the composition and abundance of macroalgal taxa compared to the type-specific communities. Such changes do not indicate any	The composition of macroalgal taxa differs moderately from type-specific conditions and is significantly more distorted than at good quality.
macroalgal cover due to anthropogenic activities.	accelerated growth of phytobenthos or higher forms of plant life resulting in undesirable disturbance to the balance of organisms present in the water body or to the physico-chemical quality of the water.	Moderate changes in the average macroalgal abundance are evident and may be such as to result in an undesirable disturbance to the balance of organisms present in the water body.
Angiosperms:		
The taxonomic composition corresponds totally or nearly totally to undisturbed conditions. There are no detectable changes in an encourage about the conditions.	There are slight changes in the composition of angiosperm taxa compared to the type-specific communities.	The composition of the angiosperm taxa differs moderately from the type-specific communities and is significantly more distorted than at good
angiosperm abundance due to anthropogenic activities.	Angiosperm abundance shows slight signs of disturbance.	quality. There are moderate distortions in the abundance of angiosperm taxa.

5.5.6. The WFD presents joint normative definitions for macroalgae and angiosperms in coastal waters at high, good and moderate status.

Annex V 1.2.4.

High status	Good status	Moderate status
All disturbance sensitive macroalgal and angiosperm taxa associated with undisturbed conditions are present.	Most disturbance sensitive macroalgal and angiosperm taxa associated with undisturbed conditions are present.	A moderate number of the disturbance sensitive macroalgal and angiosperm taxa associated with undisturbed conditions are absent.
The levels of macroalgal cover and angiosperm abundance are consistent with undisturbed conditions.	The level of macroalgal cover and angiosperm abundance shows slight signs of disturbance.	Macroalgal cover and angiosperm abundance is moderately disturbed and may be such as to result in an undesirable disturbance to the balance of organisms present in the water body.

Benthic invertebrate fauna

- 5.5.7. The classification of benthic invertebrate fauna in transitional and coastal waters must be based upon:
 - composition;
 - abundance.

It also mentions both disturbance sensitive taxa and taxa indicative of pollution.

5.5.8. The WFD presents normative definitions of benthic invertebrate fauna at high, good and moderate status.

Annex V 1.2.3. & 1.2.4.

High status	Good status	Moderate status
The level of diversity and abundance of invertebrate taxa is within the range normally associated with undisturbed conditions.	The level of diversity and abundance of invertebrate taxa is slightly outside the range associated with the type-specific conditions.	The level of diversity and abundance of invertebrate taxa is moderately outside the range associated with the type-specific conditions.
All the disturbance-sensitive taxa associated with undisturbed conditions are present.	Most of the sensitive taxa of the type-specific communities are present.	Taxa indicative of pollution are present Many of the sensitive taxa of the type specific communities are absent.

Fish fauna

- 5.5.9. The classification of fish fauna is only required in transitional waters and must be based upon:
 - composition
 - abundance.

It also mentions disturbance sensitive specie.

5.5.10. The WFD presents normative definitions of the fish fauna at high, good and moderate status for **transitional waters** (Annex V, 1.2.3, 1.2.4).

Annex V 1.2.3.

High status	Good status	Moderate status
Species composition and abundance is consistent with undisturbed conditions.	The abundance of the disturbance- sensitive species shows slight signs of distortion from type specific conditions attributable to anthropogenic impacts on physico-chemical or hydromorphological quality elements.	A moderate proportion of the type-specific disturbance-sensitive species are absent as a result of anthropogenic impacts on physicochemical or hydromorphological quality elements.

5.6. CLASSIFICATION OF THE HYDROMORPHOLOGICAL AND PHYSICO-CHEMICAL SUPPORTING ELEMENTS

5.6.1. The hydromorphological and physico-chemical elements are supporting elements for the classification of ecological status.

Hydromorphological Elements

5.6.2. The classification of hydromorphological quality elements in transitional and coastal waters must be based upon:

Annex V, 1.1.3.

Annex V,1.1.4.

Transitional waters (Annex V, 1.1.3)	Coastal waters (Annex V, 1.1.4)
Morphological conditions:	Morphological conditions:
depth variation	depth variation
quantity, structure and substrate of the bed	structure and substrate of the coastal bed
structure of the inter-tidal zone	structure of the inter-tidal zone
Tidal regime:	Tidal regime:
freshwater flow	direction of dominant currents
wave exposure	wave exposure



Look out! Hydromorphological elements are only included in the classification of high ecological status. For a waterbody to be at high status the biological, hydromorphological and physico-chemical quality elements must be at high status (Figure 5.1).

5.6.3. The WFD presents definitions of the hydromorphological quality elements at high, good and moderate status for **transitional waters** (Annex V, 1.2.3.):

Annex V 1.2.3.

High status	Good status	Moderate status	
Morphological conditions:			
Depth variations, substrate conditions, and both the structure and condition of the inter-tidal zones correspond totally or nearly totally to undisturbed conditions.	Conditions consistent with the achievement of the values specified above for the biological quality elements.	Conditions consistent with the achievement of the values specified above for the biological quality elements.	
Tidal regime:			
The freshwater flow regime corresponds totally or nearly totally to undisturbed conditions.	Conditions consistent with the achievement of the values specified above for the biological quality elements.	Conditions consistent with the achievement of the values specified above for the biological quality elements.	

5.6.4. The WFD presents definitions of the hydrological quality elements at high, good and moderate status for **coastal waters** (Annex V, 1.2.4):

Annex V 1.2.4.

High status	Good status	Moderate status
Morphological conditions:		
The depth variation, structure and substrate of the coastal bed, and both the structure and condition of the inter-tidal zones correspond totally or nearly totally to the undisturbed conditions.	Conditions consistent with the achievement of the values specified above for the biological quality elements.	Conditions consistent with the achievement of the values specified above for the biological quality elements.
Tidal regime:		
The freshwater flow regime and the direction and speed of dominant currents correspond totally or nearly totally to undisturbed conditions.	Conditions consistent with the achievement of the values specified above for the biological quality elements.	Conditions consistent with the achievement of the values specified above for the biological quality elements.

Physico-Chemical Elements

5.6.5. The WFD presents normative definitions of ecological status classifications (Annex V, 1.1.3, 1.1.4). For the purposes of classification of the physico-chemical quality elements in transitional and coastal waters, the following is to be included:

Annex V 1.1.3. and 1.1.4.

General:

- Transparency
- Thermal conditions
- Oxygenation conditions
- Salinity
- Nutrient conditions

Specific Pollutants:

- Pollution by all priority substances identified as being discharged into the body of water
- Pollution of other substances identified as being discharged in significant quantities into the body of water
- 5.6.6. The WFD presents normative definitions of the physico-chemical elements at high, good and moderate status for **transitional** and **coastal waters** (Annex V, 1.2.3, 1.2.4).

Annex V 1.2.3. and 1.2.4.

High status	Good status	Moderate status	
General conditions:			
The physico-chemical elements correspond totally or nearly totally to undisturbed conditions. Nutrient concentrations remain within the range normally associated with undisturbed	Temperature, oxygenation conditions and transparency do not reach levels outside the ranges established so as to ensure the functioning of the ecosystem and the achievement of the values specified above for the biological	Conditions consistent with the achievement of the values specified above for the biological quality elements.	
conditions.	quality elements.		
Temperature, oxygen balance and transparency do not show signs of anthropogenic disturbance and remain within the ranges normally associated with undisturbed conditions.	Nutrient concentrations do not exceed the levels established so as to ensure the functioning of the ecosystem and the achievement of the values specified above for the biological quality elements.		
Specific synthetic pollutants:			
Concentrations close to zero and at least below the limits of detection of the most advanced analytical techniques in general use.	Concentrations not in excess of the standards set in accordance with the procedure detailed in Section 1.2.6 without prejudice to Directive 91/414/EC and Directive 98/8/EC. (<environmental quality="" standard).<="" td=""><td>Conditions consistent with the achievement of the values specified above for the biological quality elements.</td></environmental>	Conditions consistent with the achievement of the values specified above for the biological quality elements.	
Specific non synthetic pollutants:			
Concentrations remain within the range normally associated with undisturbed conditions (background levels).	Concentrations not in excess of the standards set in accordance with the procedure detailed in Section 1.2.6. without prejudice to Directive 91/414/EC and Directive 98/8/EC. (<environmental quality="" standard).<="" td=""><td>Conditions consistent with the achievement of the values specified above for the biological quality elements.</td></environmental>	Conditions consistent with the achievement of the values specified above for the biological quality elements.	

Specific Pollutants

- 5.6.7. Under 'Chemical and physico-chemical elements supporting the biological elements', the Directive refers to specific pollutants. These are understood to mean substances not included in the chemical status assessment i.e. priority substances for which European EQSs have not yet been agreed or other substance identified as being discharged in significant quantities into the body of water. These may be described as:
 - a) Specific synthetic pollutants.
 - b) Specific non-synthetic pollutants.

5.6.8. The word "specific" indicates that not all pollutants listed in Annex VIII, points 1-9. (or any others) must be considered.



Look out! The IMPRESS Guidance Document produced by CIS working group 2.1 (WFD CIS Guidance Document No. 3) provides guidance on how specific pollutants are to be identified in the pressures and impacts analysis.

- 5.6.9. Specific pollutants are included in ecological status and accordingly there are five class categories. The definitions for specific pollutants at high status are stringent (Annex V Tables 1.2.3. and 1.2.4.).
- 5.6.10. This definition has been subject to a long political debate (*cf.* OSPAR) and it is clear that no scientific specification can be given for terms such as "close to zero". These issues are being examined by a sub-group of the Expert Advisory Forum on Priority Substances (EAF PS) dealing with Analysis and Monitoring (AMPS). It is recommended that the approach adopted by the EAF PS, AMPS group, be adopted for substances for which national detection limits and background concentrations are to be set.

5.7. THE RELATIONSHIP BETWEEN CHEMICAL AND ECOLOGICAL STATUS

5.7.1. Chemical status refers only to those priority substances for which Environmental Quality Standards (EQSs) are set at the European level.

Annex V, 1.4.3

"Where a body of water achieves compliance with all the environmental quality standards established in Annex IX (existing List I substances, Dangerous Substances Directive), Article 16 (Priority Substances, Annex X) and under other relevant Community legislation setting environmental quality standards it shall be recorded as achieving good chemical status. If not, the body shall be recorded as failing to achieve good chemical status."

5.7.2. Chemical status is only divided into 2 classes; good status and bad status and good status is defined as being less than the EQS.

Relationship between Chemical Status and Ecological Status

5.7.3. Once European EQSs have been established, those substances are **NOT** included in ecological status. There are currently 18 of these from the existing Dangerous Substance Directive. More will be added to this list by the end of 2003 for the Annex X. These EQSs are to be agreed by the Expert Advisory Forum on Priority Substances. Until European EQSs have been agreed, priority substances are part of the ecological status.

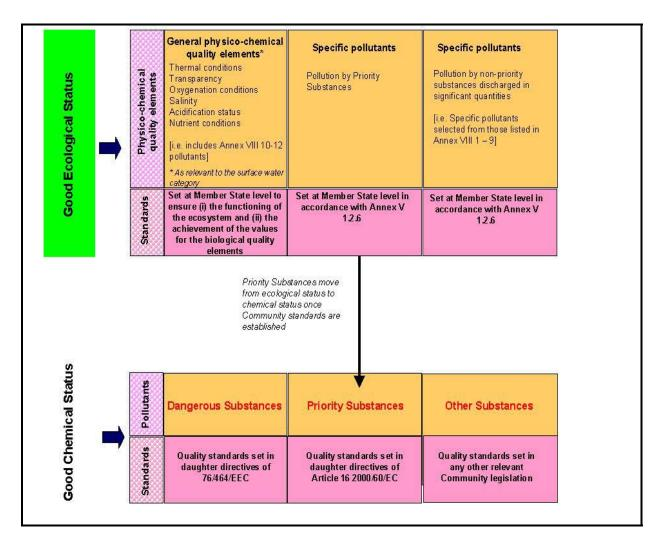


Figure 5.5. The relationship between good ecological status and good chemical status.

Section 6 - Toolbox

6.1. Introduction

- 6.1.1. This toolbox contains examples of existing classification schemes and tools for transitional and coastal waters that may be suitable for testing by Member States.
- 6.1.2. It must be stressed that very little testing of these tools for the purposes of the WFD has been completed yet. Member States are encouraged to test existing classification schemes and tools in their ecoregion and share the results and knowledge gained with experts from other Member States.

6.2. PHYTOPLANKTON

Tools currently available in Member States to assess the ecological status of phytoplankton:

6.2.1. Several tools for classifying the ecological status of phytoplankton in transitional and coastal waters are presented here although no single suggested tool meets all the requirements of the Directive.

6.2.2. OSPAR - Comprehensive Procedure

The OSPAR Comprehensive Procedure provides a framework for classifying the trophic status of marine waters into three classes; non-problem, problem and potential problem areas. The criteria include the maximum and mean chlorophyll *a* concentrations (a surrogate for algal biomass) and the presence / concentration of nuisance / toxic algae species, providing some measure of composition and abundance.



Look out! The OSPAR Common Assessment Criteria is an area of study that is still evolving. An example of the agreed criteria at the time of publishing can be found in Section 6.6 of the toolbox. Member States must endeavour to use the latest version of the criteria which at the time of publication of this Guidance Document could be found on the OSPAR website at www.ospar.org/ see Measures, Agreements, Agreement 2002-20.

6.2.3. Tentative classification tool for phytoplankton under development in France by IFREMER.

As part of a global classification tool for transitional and coastal waters, France is currently developing a classification tool for phytoplankton, building on the work undertaken for the Shellfish Hygiene Directive.

6.2.4. EC Shellfish Hygiene Directive: (Council Directive 91/492/EEC of 15 July 1991 laying down the health conditions for the production and the placing on the market of live bivalve molluscs.)

The purpose of this Directive is to protect public health and includes a requirement to monitor the presence of plankton containing marine biotoxins. Periodic sampling is required to detect changes in the composition and distribution of specific plankton that produce biotoxins. When threshold values are reached, more intensive sampling is undertaken.

Do the available tools available fulfill the requirements of the Directive?

6.2.5. OSPAR Comprehensive Procedure

The Comprehensive Procedure is not fully compatible with the requirements of the Directive, but there is the potential to develop the criteria further to fit the Directive's requirements. The procedure includes algae composition but focuses on nuisance and toxic algae rather than the whole community. It also includes a measure of biomass in terms of chlorophyll a, which may not be sensitive enough in many areas. The Comprehensive Procedure may have to be adapted for region-specific circumstances, but clearly could be used as a framework for further development of classification tools under the WFD.

6.2.6. Tentative classification scheme for phytoplankton under development in France by IFREMER

The threshold values for nuisance/toxic algal species are strongly associated with detecting diarrhetic and paralytic shellfish poisoning species, rather than any measure of ecological status. The links between the two have been the subject of debate among marine scientists for many years. It is clear that the links will need to be further explored. This French classification tool, which is under development, takes into account the abundance of phytoplankton species that are toxic for both human health and flora and fauna as well as those species that are used as an eutrophication indicator. The tool does not include measures of biomass of the population.

6.2.7. Summary of the tentative classification tool for phytoplankton under development in France by IFREMER.

1. Phytoplankton species toxic for human health

Species: those species producing DSP, PSP and ASP toxins. Dinophysis spp., Alexandrium

minutum, Gymnodinium catenatum, Gymnodinium breve, Prorocentrum minimum.

Thresholds: DSP negative results of biological tests

PSP 80 μg.100g⁻¹

ASP 20 g. g-1 domoic acid

<u>Indicator</u>: Number of weeks of positive results over a 5-year moving period.

Classification:

Table 6.1. Classification of number of positive results of DSP and PSP over a 5 year moving period.

High (blue)	Good (green)	Moderate (yellow)	Poor (orange)	Bad (red)
0	1-5	6-15	16-25	>25

Table 6.2. Classification of number of positive results of ASP over a 5 year moving period.

High (blue)	Good (green)	Moderate (yellow)	Poor (orange)	Bad (red)
0	1	2-3	4-5	>5

2. Phytoplankton species toxic for the flora or the fauna:

Species: Gymnodinium cf. nagasakiense (= G. nagasakiense, G. aureolus, G. mikimotoi), G.

splendens (=G. sanguineum), G. breve (=Ptychodiscus brevis), Gyrodinium spirale, Prorocentrum micans (= P. arcuatum = P gibbosum) (main species) + P. minimum (= P. balticum = P. cordatum) (high proportion species), P. gracile, P. lima (=P marinum); P. triestum (=P. redfieldii) (low proportion species) + P. compressum, P. mexicanum (sporadic species), Dictyocha sp., Heterosigma carterae, Fibrocapsa

japonica, Chrysochromulina spp.

Thresholds: A bloom occurrence means >106 cell.l-1

Indicator: Total number of bloom occurrences over a 5 years moving period.

Classification:

Table 6.3. Classification of the number of blooms of phytoplankton species toxic for the flora or fauna over a 5 year moving period.

High (Blue)	Good (Green)	Moderate (yellow)	Poor (Orange)	Bad (red)
0	1-2	3-5	6-10	>10

3. Phytoplankton species used as a eutrophication indicator

Species: All species

Thresholds: A bloom occurrence means >10⁵ cell.l-1

<u>Indicator</u>: Total number of bloom occurrences over a 5 years moving period.

Classification:

Table 6.4. Classification of the number of blooms of phytoplankton species used as an eutrophication indicator over a five year moving period.

High (Blue)	Good (Green)	Moderate (yellow)	Poor (Orange)	Bad (red)
0-	10	11-20	21-40	>40

6.3. OTHER AQUATIC FLORA

Tools currently available in Member States to classify other aquatic flora:

- 6.3.1. The **OSPAR Comprehensive Procedure** has criteria for macrophytes which are region specific and include a shift from long-lived to short-lived nuisance species. These regional criteria have still to be developed.
- 6.3.2. **Sweden** has a classification system covering both chemical elements as well as biota. Below is presented some examples from the Swedish classification scheme (angiosperms and rocky shore communities).
- 6.3.3. **Greece** is developing a classification tool for seaweed and seagrasses.
- 6.3.4. **Spain** has developed a classification tool for rocky shore communities using multivariate methods.

Do the tools available fulfill the requirements of the Directive?

- 6.3.5. The OSPAR Criteria for macrophytes could be developed further on a regional basis to take into account WFD requirements.
- 6.3.6. The Swedish classification tool does not fulfill all the criteria in the WFD, but the tool is being adjusted at the moment and could be tested for the relevant ecoregions.
- 6.3.7. The Greek tool compares composition and abundance of sensitive and non-sensitive species and could be tested in more areas.
- 6.3.8. The Spanish tool fulfils the criteria and could be tested in more areas.

6.3.9. Summary of the **Swedish Classification Tool for Angiosperms and Rocky Shore Communities** (Swedish Environmental Protection Agency 2000). A full presentation can be downloaded at: www.environ.se

The term "macrovegetation" refers to plants that are large enough to be readily visible to the naked eye. The species composition of vegetation is affected by two aspects of eutrophication – an increased supply of nutrients, and increased turbidity (increasing number of particles). In some cases, the distribution and species composition of the vegetation can also be influenced by thick layers of ice, other pollutants, wave actions from heavy boat traffic, etc.

The correct interpretation of macrovegetation characteristics requires knowledge of natural variations in the flora associated with various parts of a coast. These variations depend to a large extent on differences in salinity. Also, there are usually important differences between the vegetation of hard bottoms (rocks, boulders, etc.) and that of soft bottoms (sand, clay, mud, etc.). Furthermore, the vegetation of exposed bottoms in outer archipelagos and along open coasts often has a different character from that of more sheltered areas.

The examples below are from the Skagerrak/Kattegat area. The scheme also covers the Baltic proper and the Bothnian Sea.

No special reference values are provided, but the conditions described in class 1 can in most cases be used as a basis for comparisons. Class 1, which is based on data from historical sources and more-or-less pristine areas, is intended to represent natural conditions.

Assessments of the macrovegetation's current conditions should be based on data gathered during the summer.

For the Skagerrak/Kattegat, there are three classifications, which can be used separately or together. A basic precondition for all three is that the salinity of the water must be greater than five parts per thousand.

Table 6.5. Classification of common eelgrass (Zostera marina) beds on soft bottoms in the Skagerrak / Kattegat.

Class	Level	Description		
1	Little or none	Dense growth of common eelgrass (Zostera marina), which occurs at depths greater than 6 metres.		
2	Moderate	Abundant growth of common eelgrass down to depths of 3 metres, sparse growth to depths of 6 metres.		
3	Significant	Common eelgrasses present to depths of 3 metres; loose filamentous algae also common.		
4	Serious	Isolated specimens of common eelgrass; loose filamentous algae dominate.		
5 Eradication		"Dead" bottom areas, or absence of stationary vegetation Possibly masses of loose algae and/or bottom layer of luminous white sulphurous bacteria (thread-like or down substance).		

Table 6.6. Classification of sheltered to moderately exposed hard bottom communities in the Skagerrak / Kattegat.

Class	Level	Description
1	Little or none	Dense stands of bladder wrack (<i>Fucus vesiculosus</i>) and/or <i>Ascophyllum nodosum</i> , (Knobbed or knotted wrack). Epiphytes consist primarily of brown and red algae, and only to a limited extent of green algae or the odd filter feeders. (Green algae may grow more abundantly on cliffs with large quantities of bird droppings.) The undervegetation is varied. In exposed areas, the bladder wrack may lack bladders and may thus be confused with <i>Fucus evanescens</i> .
2	Moderate	Dense stands of <i>Fucus vesiculosus</i> and/or <i>Ascophyllum nodosum</i> , which are partly covered with epiphytic green algae. Also present are <i>Fucus evanescens</i> and the red alga <i>Porphyra purpurea</i> .
3	Significant	Sparse stands of bladder wrack. <i>Fucus evanescens</i> often more abundant, together with belts of green algae. <i>Porphyra purpurea</i> may also be common. The bladder wrack is covered with thick growths of green algae and/or filtering animal species.
4	Serious	Sparsely distributed specimens of <i>Fucus vesiculosus</i> or <i>Fucus evanescens</i> , often covered with thick growths of green algae and/or filtering animal species. Loose drifting algae may also be common.
5	Eradication	Perennial brown algae such as bladder wrack are lacking entirely. Vegetation is dominated by stands of green algae or drifting carpets of algae, usually of the genera <i>Enteromorpha</i> (grass kelp) and <i>Blidingia</i> , but also <i>Cladophora</i> . Alternatively, no algae larger than 1 cm are present; instead, there are "bluegreen algae" (cyanobacteria) and other bacteria.

This classification applies to the vegetation of rocky bottoms to depths of 0–1 metre. Inventories should be made during the period 1 June–31 August. Areas affected by heavy layers of ice or intensive boat traffic should not be used.

Table 6.7. Classification of exposed hard bottom communities in the Skagerrak/Kattegat.

Class	Level	Description
1	Little or	Macroalgae grow at depths greater than 25 metres
1	none	
2 Moderate Macroalgae grow at depths of at least 20 metres.		Macroalgae grow at depths of at least 20 metres.
3	Significant	Macroalgae grow at depths of up to 10–25 metres
4 Serious		Macroalgae grow at depths of up to 5 metres. Perennial species are present, but short-lived species dominate.
5	Eradication	Macroalgae grow at maximum depths of up to 1-2 metres. Perennial species are completely lacking.

This classification applies to the vegetation of hard bottoms to depths of 0–20 metres. Inventories require diving, and should be taken during the period 1 April–31 October. Class 1 requires sites that are at least 25 metres deep or have well-developed vegetation at 20 metres.

6.3.10. Summary of the **Greek classification tool for seaweed and seagrasses** (Orfanidis *et al.*, 2002).

A model to estimate the ecological status and identify restoration targets of transitional and coastal waters was developed. Marine benthic macrophytic species (seaweeds, seagrasses) were used to indicate shifts in the aquatic ecosystem from the pristine state with late-successional species (Ecological State Group (ESG) I) to the degraded state with opportunistic (ESG II) species. The first group comprises species with a thick or calcareous thallus, low growth rates and long life cycles (perennials) whereas the second group includes sheet-like and filamentous species with high growth rates and short life cycles (annuals). Seagrasses were included in the first group, whereas Cyanophyceae and species with a coarsely branched thallus were included in the second group.

The evaluation of ecological status into five categories from high to bad includes a cross comparison in a matrix of the ESG and a numerical scoring system. The model could allow comparisons, ranking and setting of priorities at regional and national levels fulfilling the requirements of the WFD. A successful application of the model was realised in selected lagoons of the Macedonian & Thrace region (North Greece) and in the Saronikos coastal ecosystems (Central Greece).

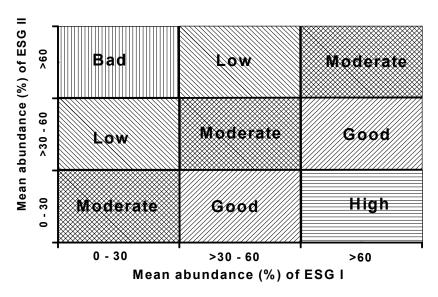


Figure 6.1. A matrix based on the mean abundance (%) of ESGs to determine the ecological status of transitional and coastal waters.

6.3.11. Summary of the **Spanish classification tool for littoral benthic communities using multivariate analysis** (Agència Catalana de l'Aigua and Centre d'Estudis Avançats de Blanes 2002).

A combination of sampling information, the species-coverage and species-biomass data matrices are developed, prior to carrying out the two- or three-dimensional cluster aggregation ordering analyses. Numerous multivariate analyses and hierarchical classification systems can be used. Each of them has advantages and weaknesses and it is up to each researcher to select the method that can best help to interpret the data. One of the multivariate analyses is the PCA (Principal Components Analysis), which uses the Euclidean metric distance, giving too much importance to the abundance/biomass of the species and is useful only if the samples are very similar. The AC (Analysis of Correspondences) uses the X² distance, which solves the problem since it gives relatively greater importance to the species with little representation. But it has a double weakness. On one side, the species that appear in very few samples but are very abundant distort the representation, and, on the other, if the samples are located along a strong gradient, the second axis is often a function of the first and then the samples are distributed in the factorial space in the form of an arc (Guttman effect). The DCA (Detrended Correspondence Analysis) has the advantages of the AC (uses the X² distance) but avoids the relationship between the second and the first axes, avoiding the Guttman effect. Hence, we have considered that it is the method that best suits our data. Another of the methods in use is the MDS (Multidimensional Scaling) and, more specifically, the non-parametric MDS, recently applied to biological data. One of the advantages of this method is that it requires very few assumptions about the data and the interrelation among samples to apply it effectively. It is a very flexible method that uses ranges of similarity among samples. This new method has not yet been applied to the environmental quality data on the Catalan coast.

The statistics packages that can be used to apply the various multivariate analyses are the CANOCO (Ter Braak, 1988) and the PRIMER (Clark & Warwick, 1994). The objective of hierarchical classification systems is to group the objects in classes or homogenous groups, so that each group is differentiated from the rest with measurements of similarity or of distance among samples. The process builds up increasingly larger groups that include some classes within others. It is presented in the form of a classification tree or dendrogram. The statistical package that will be used to apply this type of classification system will be the PRIMER (Clark & Warwick, 1994). All the analyses have considered the overall set of species (flora and fauna) and have eliminated all those species that appear in less than 2% of the samples, considering that they are hardly representative of the community.

6.4. BENTHIC INVERTEBRATE FAUNA

Tools currently available in Member States to classify benthic invertebrate fauna

- 6.4.1. **Norway has** a classification tool covering both chemical elements as well as biota.
- 6.4.2. **Greece** is developing a classification tool for benthic invertebrate fauna.
- 6.4.3. **Spain** has developed a biotic index to establish the ecological quality of soft bottom benthos. The index has been designed for use with in European estuarine and coastal environments.
- 6.4.4. The **UK** has started to test the Spanish classification tool within a number of estuaries and this work is to be continued over the forthcoming year.
- 6.4.5. The **OSPAR Comprehensive Procedure** includes benthic invertebrate fauna as a possible indirect effect of eutrophication in relation to zoobenthos kills from oxygen depletion and / or long-term changes in zoo-benthos biomass and species composition due to nutrient enrichment (see Section 6.6).

Do the tools available fulfill the requirements of the Directive?

6.4.6. All of the existing methods either have limitations to areas they can be used or are not yet widely tested. Methods combining composition, abundance and sensitivity may be the most promising.

6.4.7. Summary of the Norwegian Classification tool for soft bottom macrofauna and chemical elements (Molvær *et al.*, 1997).

This Norwegian classification tool uses the faunal diversity of soft bottom macrofauna to assess ecological status. The present form of the system has been used since 1997 and a former version was used from 1993. The system also includes chemical elements and harmful substances in biota and will be adjusted to fit the requirements of the WFD.

The faunal diversity is measured by the Shannon-Wiener index (H') (Shannon and Weaver 1963) and the Hurlbert rarefaction method (Hurlbert 1971). Samples must be quantitative, usually taken with a 0.1 m² grab and the samples are sieved on 1 mm screens. Calculations are carried out using four or five pooled samples representing 0.4-0.5 m² bottom surface, but is also used for single samples as well.

In addition to fauna the organic content of the sediment is measured in terms of total organic carbon (TOC) using an elemental analyser. The measured values are adjusted for the content of silt and clay (fine fraction) in the sediments. This part of the tool has to be developed further as it does not fit in all areas.

The classification is shown in Table 6.8. The class limits have been set using a large number of samples (> 500) from Norwegian waters taken under different environmental conditions as a reference basis. The limit between class II (good conditions) and class III (fair conditions) has been set at the median value for the indices, i.e. such that classes I and II encompass 50 % of the samples and classes III, IV and V the other 50 %. The further separation between classes has been based on the calculation of percentiles. In addition, expert judgement is used to adjust the values according to the environmental conditions.

Table 6.8. The Norwegian system for classification of environmental status with regard to fauna and total organic content (TOC) of soft sediments.

			Classes			
	Parameters	I Very Good	II Good	III Fair	IV Bad	V Very bad
Diversity of soft-bottom fauna	Shannon-Wiener index (H'_{log2})					
	Hurlbert's index ES _{n=100}					
Sediments	TOC (mg/g)					

6.4.8. Summary of the **Greek classification tool for benthic invertebrate fauna** (Simboura and Zenetos 2002).

The general scheme proposed for the implementation of WFD requirements into Greek coastal waters with the use of macrozoobenthic quality element, comprises three steps leading to the typological justification of water body types and the classification of ecological quality (Simboura & Zenetos, 2002). These steps are briefly described bellow:

- a) Definition of habitat types. The outline of the major benthic habitat types occurring in the Mediterranean is essential for linking water body types and benthic habitat types and also for the implementation of classical classification tools as the diversity indices.
- **b)** Definition of benthic indicator species. These are species which according to the literature are either sensitive and characterise a given habitat type by their dominance or exclusive presence in the specific habitat, or are tolerant and indicate instability or pollution. Linking sensitive indicator species to a habitat type serves as a biological justification of the typological definition of a given water body.
- c) Development of a new Biotic index (BENTIX). The new index was developed on the basis of former indices which combine the relative percentages of five ecological groups of species with varying degree of sensitivity to disturbance factors, into a single formula. The innovation of the new index lies in the reduction of the ecological groups from five to three and finally to two as described below. Reducing the number of groups has the advantage of avoiding uncertainty regarding the grouping (two groups instead of five) and also of increasing the simplicity of its calculation.

Ecological groups:

Group 1 (GI). Species belonging to this group are very sensitive to disturbance conditions in general. This group correspond to the k-strategy species, with relatively long life, slow growth and high biomass. Also species indifferent to disturbance always present in low densities with non-significant variations with time are included in this group, as they cannot be considered as tolerant by any degree.

Group 2 (GII). This group includes species tolerant to disturbance or stress whose populations may respond to enrichment or other sources of pollution by an increase in density (slightly unbalanced situations). This group also includes second-order opportunistic species, or late successional colonisers with r-strategy: species with short life span, fast growth, early sexual maturation and larvae throughout the year.

Group 3 (GIII). First order opportunistic species (pronounced unbalanced situations), pioneers, colonisers, species tolerant to hypoxia.

The derived formula gives a series of continuous values from 2 to 6, being 0 when the sediment is azoic. By assigning the factor 2 to both groups GII and GIII, the ecological groups are finally reduced to two: the sensitive and the tolerant.

Bentix Index = {6 X %GI + 2 X (% GII + % GIII)}/100

A classification system appears as a function of the Bentix Index including five levels of ecological quality. The Bentix Index is independent from the habitat type and the sample size, does not require exhaustive taxonomic effort and is easy in its calculation and use.

 Table 6.9.
 Pollution Classification, Bentix Index and Ecological Status.

Pollution Classification	BC	Ecological Status
Normal	4.5 ≤ BC < 6	High
Slightly polluted, transitional	3.5 ≤ BC < 4.5	Good
Moderately polluted	2.5 ≤ BC < 3.5	Moderate
Heavily polluted	2 ≤ BC < 2.5	Poor
Azoic	0	Bad

6.4.9. Summary of the Spanish marine Biotic Index to establish the ecological quality of soft-bottom benthos within European estuarine and coastal environments (Borja *et al.*, 2000).

The index developed is based on that first used by Glémarec and Hily (1981) and then by Hily (1984), which utilises soft-bottom benthos to construct a biotic index. Hily (1984) and Glémarec (1986) stated that the soft-bottom macrofauna could be ordered in five groups, according to their sensitivity to an increasing stress gradient (i.e. increasing organic matter enrichment). These groups have been summarized by Grall and Glémarec (1997), as outlined below.

Group I: Species very sensitive to organic enrichment and present under unpolluted conditions (initial state).

Group II: Species indifferent to enrichment, always present in low densities with non-significant variations with time (from initial state, to slight unbalance).

Group III: Species tolerant to excess organic matter enrichment. These species may occur under normal conditions, but their populations are stimulated by organic enrichment (slight unbalance situations).

Group IV: Second-order opportunistic species (slight to pronounced unbalanced situations). Mainly small sized polychaetes: subsurface deposit-feeders, such as cirratulids.

Group V: First-order opportunistic species (pronounced unbalanced situations). These are deposit-feeders, which proliferate in reduced sediments.

The distribution of these ecological groups, according to their sensitivity to pollution stress, provides a biotic index with eight levels, from 0 to 7 (Hily, 1984, Hily *et al.*, 1986; Majeed, 1987). Based upon Hily's model (Hily, 1984; Hily *et al.*, 1986, Majeed, 1987), and in order to improve the index, a single formula was proposed. This is based upon the percentages of abundance of each ecological group, within each sample, to obtain a continuous index (the Biotic Coefficient, BC), where:

BC =
$$\{(0 \times \%GI) + (1.5 \times \%GII) + (3 \times \%GIII) + (4.5 \times \%GIV) + (6 \times \%GV)\}/100$$

In this way, use of the Biotic Coefficient can derive a series of continuous values, from 0 to 6, being 7 when the sediment is azoic. The result obtained is a "pollution classification" of a site which is a function of the Biotic Coefficient. Consequently, this represents the benthic community "health", represented by the entire numbers of the Biotic Index.

Site Pollution	Biotic	Biotic	Dominating	Benthic Community Health
Classification	Coefficient	Index	Ecological Group	
Unpolluted	$0.0 < BC \le 0.2$	0	I	Normal
Unpolluted	$0.2 < BC \le 1.2$	1		Impoverished
Slightly Polluted	$1.2 < BC \le 3.3$	2	III	Unbalanced
Meanly Polluted	$3.3 < BC \le 4.3$	3		Transitional to pollution
Meanly Polluted	$4.3 < BC \le 5.0$	4	IV-V	Polluted
Heavily Polluted	$5.0 < BC \le 5.5$	5		Transitional to heavy pollution
Heavily Polluted	5.5 < BC ≤ 6.0	6	V	Heavy polluted
Extremely Polluted	Azoic	7	Azoic	Azoic

The index has been validated and has been shown to be able to detect differences between control and contaminated stations (based on the oxygenation at bottom waters, and organic matter and heavy metal content of the sediments). The results were published in Marine Pollution Bulletin (Borja *et al.*, 2000). This index could comply with the requirements of the WFD if combined with measures of abundance and diversity.

6.5. FISH

Tools currently available in Member States to classify fish fauna

- 6.5.1. No tools are commonly used at the moment in Europe.
- 6.5.2. Within the **UK** a fish classification tool that was developed for assessing the status of fish communities in estuaries within South Africa is currently being tested.
- 6.5.3. **Belgium** has developed an estuarine fish index for the Scheldt estuary in Flanders.

Do the available tools fulfill the requirements of the Directive?

- 6.5.4. The **South African tool being tested by the UK**: includes a measure of both the composition and abundance of the fish fauna.
- 6.5.5. The **Belgium** classification tool considers the composition of the fish community. The tool does not include a direct measure of abundance.

6.5.6. Summary of the South African Fish Classification System currently being tested within the UK.

Introduction

The UK is currently testing a fish classification system developed in South Africa. It is believed that although this approach was developed to assess the status of fish communities in estuaries in South Africa, it could also be applied to European estuaries. Until adequate datasets are available, full testing and refinement of the categories in Table 6.11 to ensure alignment with the normative definitions in the Directive will not be possible.

The approach described below was developed in order to provide a state of the environment indicator and monitoring tool within South Africa. Research was based on a 7-year intensive field sampling program during which 257 estuaries were visited. Using fisheries data and typological classification, biogeographic regions were identified and characterised in order to form six basic estuary types (Harrison et al., 2000).

The fish community structure within each estuary type was investigated, with each estuary type being found to contain a fairly distinctive fish assemblage. From this an Estuarine Classification Scheme was developed. The fish community structure (species richness, composition & relative abundance) of each estuary type within a biogeographic region is described and used as a reference against which each estuary is assessed.

Methods

A multi-method sampling approach was used including seine netting and gill netting. Sampling was generally carried out until no new species were encountered or until all representative habitats within the estuary had been sampled.

The fisheries data was then analysed using the Bray-Curtis similarity co-efficient which was essential for standardisation of sampling effort. The Bray-Curtis coefficient reflects the differences between two samples due to differing community composition and/or differing total abundance. Standardisation removes any effect of the latter.

These results showed that estuarine fish communities within each geomorphological type formed groups which were related to their geographical position & biogeography.

Classification

Having determined the biogeographic boundaries along the South African coast the fish community structure was investigated in relation to estuary type. Data analysis used a combination of hierarchical agglomerative clustering and non-metric multi-dimensional scaling (MDS) using PRIMER (Clark and Warwick 1994).

The concept of biological community health (in relation to the ecosystem) was used and termed 'Fish Community Status (Health)'. It uses the 'Community Degradation Index (CDI)' which measures the degree of dissimilarity (degradation) between a potential fish assemblage and the actual measured fish assemblages. This was then modified into the 'Biological Health Index' (BHI) to provide a measure of the similarity between the potential and actual fish assemblages (Cooper *et al.*, 1994). The index ranges from 0 (poor) to 10 (good). Although the BHI is a useful tool in condensing information on estuarine fish assemblages into a single value (the index is based on presence/absence data) it does not take into account the relative proportions of the species present.

Whitfield and Elliott (2002) give examples of indexes which can be used to condense biological community data and suggest how these parameters could be used to determine the degree of human induced change within an estuary (Table 6.11).

Table 6.11. Fish-based parameters that could be used in a single or composite scoring system (the higher the score, the more natural the system) for monitoring human induced changes within an estuary. Some of the indicators are subjective and qualitative whereas others are more objective and quantitative.

Level	Indicator	Value	Score
1. Fish	1(a). Species abundance/	Artificially low	1
species	biomass	Medium/high	3
	1(b). Keystone/indicator	Present	3
	species	Absent	1
	1(c). Alien/introduced	Presence of alien/introduced species	1
	species	Absence of alien/introduced species	3
	1(d). Fish species health	Toxic accumulations present	1
	_	Toxic accumulations absent	3
2. Fish	Fish 2(a). Harrison et al. (2000) Similarity with mean number of taxa:		
community	community Species richness index >95% upper confidence inter		5
		Within 95% confidence intervals	3
		<95% lower confidence interval	1
	2(b). Harrison et al. (2000)	Similarity with reference condition:	
	Bray-Curtis	>50 th percentile similarity	5
	presence/absence	10 th – 50 th percentile similarity	3
	similarity index	<10 th percentile similarity	1
	2(c). Harrison et al. (2000)	Similarity with reference condition:	
	Bray-Curtis percentage	>50 th percentile similarity	5
	abundance similarity	10 th – 50 th percentile similarity	3
	index	<10 th percentile similarity	1
	2(d). Deegan et al. (1997)	EBI value (eight metrics used):	
	Estuarine Biotic Integrity	Score 31 – 40	5
	Index (number and/or	Score 21 – 30	3
	biomass)	Score 0 – 20	1

6.5.7. Summary of the **of an estuarine fish index (EFI) for the Scheldt estuary in Flanders (Belgium)** (Goethals *et al.*, 2002, Adriaenssens *et al.*, 2002a, Adriaenssens *et al.*, 2002b).

The Estuarine Fish Index consists of seven metrics, which each aim to assess a different functional aspect of the estuarine fish assemblages and the integrated quality of the ecosystem.

Description of the score system

Application area: Schelde estuary between Burcht and the Dutch Belgian border, based on salinity measurements

Description of reference conditions: a combination of historical data, data from similar European Estuaries (e.g. Eems-Dollard), expert knowledge and recent data collections.

Data collection: double fykes (type 120/80). Fykes were emptied every three days. Data were based on averaging data collected during one month, recalculated as average catch per day per fyke for a particular month.

Table 6.12. Metrics, variables and scoring system:

Parameter	Score					
	1	2	3	4	5	
Total number of species	>=4	5-14	15-19	20-24	>24	
Type species*						
% Flounder	<=5	>5-10			>10-50	
		>50-80				
% Smelt	<=5	>5-10			>10-50	
		>50-80				
Trophic composition*						
% omnivores	<=1	>1-2.5			>2.5-20	
	>80	>20-80				
% piscivores	<=5	>5-10			>10-50	
•	>80	>50-80				
♦ Tolerance	<1.20	1.20-1.59	1.60-1.99	2-3	>3	
Estuarine resident species*						
Number E.R.S.	<2	2	3	4	>4	
% E.R.S.	<5	5-10			>10-<40	
	>50	40-50				
% diadromous species	<=5	5-10			>10-70	
<u>-</u>	>80	>70-80				
% marine juvenile migrating	<=10	5-10	>20-30		>30-70	
species	>90	>80-90	>70-80			

^{*}adding missing scores 3, 4 (and 5) would be of no ecological relevance, presence of extremely low as well as extreme high number reflect deterioration

[♦] A tolerance score was attributed to each fish species present.

Overall classification of the estuarine fish index, is the average of the seven metric sores as shown in Table 6.13.

Table 6.13. Estuarine Fish Index quality classes.

colorcode	EFI-value	Classification
	>4,5	excellent
	4-<4,5	good
	3-<4	moderate
	2-<3	bad
	<2	very bad

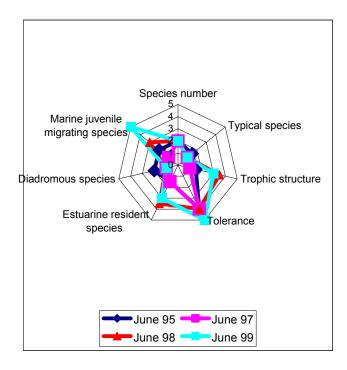


Figure 6.2. Visual presentation of the evolution for the 7 metric scores at Bath.

6.6. CLASSIFICATION SCHEMES FOR BIOLOGICAL QUALITY ELEMENTS

The OSPAR Comprehensive Procedure.

- 6.6.1. Marine eutrophication is one of the main issues that has been dealt with for over 10 years in the context of the North Sea Conferences (Declarations of London 1987, den Hague 1990, Esbjerg 1995) and OSPAR. Consequently, PARCOM Recommendation 88/2 recommends that OSPAR Contracting Parties:
 - (i) take effective national steps in order to reduce nutrient inputs into areas where these inputs are likely, directly or indirectly, to cause pollution;
 - (ii) aim to achieve a substantial reduction (in the order of 50 %) in the inputs of phosphorus and nitrogen into these areas between 1985 and 1995, or earlier if possible.
- 6.6.2. The Comprehensive Procedure for the Identification of the Eutrophication Status of the Maritime Area is a main element of that strategy. The Strategy has the aim of identifying the eutrophication status of all parts of the maritime area by the year 2002 and asks for every effort to be made to combat eutrophication in order to achieve, by the year 2010, a healthy marine environment where eutrophication does not occur.
- 6.6.3. The Comprehensive Procedure consists of a set of assessment criteria that may be linked to form a holistic and common assessment of the eutrophication status of the maritime area. Through this process the OSPAR maritime area is classified into areas which are considered to be problem, potential problem, or non-problem areas with regard to eutrophication. Repeated application of the Comprehensive Procedure should identify any change in the eutrophication status of a particular area.
- 6.6.4. The Comprehensive Procedure comprises two steps. The first step is the screening procedure which is a broad-brush process to identify obvious non-problem areas with regard to eutrophication. Following that step, all areas not identified as non-problem areas shall be subject to the Comprehensive Procedure.



The Comprehensive Procedure is specifically designed to assess the effects of eutrophication within the North-East Atlantic. This is just one of the pressures that a classification scheme for the WFD should be able to detect.

6.6.5. The following is a summary of the **Comprehensive Procedure** (OSPAR 1997).



Look out! The OSPAR Common Assessment Criteria is an area of study that is still evolving. An example of the agreed criteria at the time of publishing can be found in Section 6.6 of the toolbox. Member States must endeavour to use the latest version of the criteria which at the time of publication of this Guidance Document could be found on the OSPAR website at www.ospar.org/ see Measures, Agreements, Agreement 2002-20.

Assessment criteria and their assessment levels within the Comprehensive Procedure

In order to enable Contracting Parties to undertake a harmonised assessment of their waters subject to the Comprehensive Procedure it was necessary to develop a number of the qualitative assessment criteria into quantitative criteria that could be applied in a harmonised way. On the basis of common denominators within a wide range of qualitative and quantitative information provided by Contracting Parties on the criteria and assessment levels already used, a set of assessment criteria were selected and further developed into quantitative criteria for use in a harmonised assessment. It should also be noted that, although the levels against which assessment is made may be region-specific, the methodology for applying these assessment criteria is based on a common approach.

The assessment criteria selected for further development fall into the following categories (Table 6.14):

Category I Degree of nutrient enrichment;

Category II Direct effects of nutrient enrichment;
Category III Indirect effects of nutrient enrichment;

Category IV Other possible effects of nutrient enrichment.

The main interrelationships between the assessment parameters and their categories are shown in Figure 6.3.

Agreed harmonised assessment criteria and their assessment levels

For each criterion an assessment level has been derived (based on a <u>level of elevation</u>) with the exception of nutrient inputs for which there should also be an examination of <u>trends</u>. The level of elevation is defined, in general terms, as a certain percentage above a background concentration. The <u>background</u> concentration is, in general terms, defined as a salinity related and/or region specific derived spatial (offshore) and/or historical background concentration.

In order to allow for natural variability in the assessment, the level of elevation is generally defined as the concentration of more than 50 % above the salinity related and/or region specific background level (e.g. DIN and DIP concentrations).

The agreed Harmonised Assessment Criteria and their respective assessment levels of the Comprehensive Procedure. **Table 6.14.**

Category I	Degree of Nutrient Enrichment
0 7	1 Riverine total N and total P inputs and direct discharges (RID)
	Elevated inputs and/or increased trends
	(compared with previous years)
	2 Winter DIN- and/or DIP concentrations ¹
	Elevated level(s) (defined as concentration > 50% above ² salinity related and/region specific natural background concentration)
	3 Increased winter N/P ratio (Redfield N/P = 16)
	Elevated cf. Redfield (> 25)
Category II	Direct Effects of Nutrient Enrichment (during growing season)
	1 Maximum and mean Chlorophyll <u>a</u> concentration
	Elevated level (defined as concentration > 50% above ² spatial (offshore) / historical background concentrations)
	2 Region/area specific phytoplankton indicator species
	Elevated levels (and increased duration)
	3 Macrophytes including macroalgae (region specific)
	Shift from long-lived to short-lived nuisance species (e.g. Ulva)
Category III	Indirect Effects of Nutrient Enrichment (during growing season)
	1 Degree of oxygen deficiency
	Decreased levels (< 2 mg/l: acute toxicity; 2 - 6 mg/l: deficiency)
	2 Changes/kills in Zoobenthos and fish kills
	Kills (in relation to oxygen deficiency and/or toxic algae)
	Long term changes in zoobenthos biomass and species composition
	3 Organic Carbon/Organic Matter

Incidence (related to II.2)

Maps, figures and mixing diagrams are available in OSPAR EUC 01/11/1 Annex 5 Appendix 4 Other values less than 50 % can be used if justified

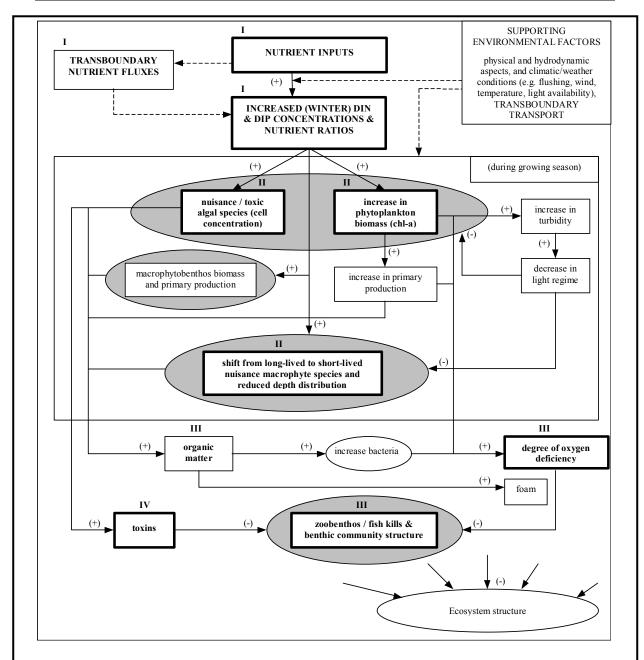


Figure 6.3. Main Interrelationships between the Assessment Parameters (in bold) of the OSPAR Comprehensive Procedure (COMPP).

Parameters for which Assessment Criteria and their assessment levels are identified are shown in boxes with bold lines. Biological elements are shaded. Continuous arrow lines with (+) and (-) indicate 'having stimulating effect upon', and 'having inhibiting effect upon', respectively. Dashed arrow lines indicate 'having influence upon'.

Key:	I	=	Category I	Degree of Nutrient Enrichment (Causative factors)
-	II	=	Category II	Direct Effects of Nutrient Enrichment
	III	=	Category III	Indirect Effects of Nutrient Enrichment
	IV	=	Category IV	Other Possible Effects of Nutrient Enrichment

Classification on the basis of the harmonised assessment criteria and their respective assessment levels

For a harmonised holistic assessment of eutrophication status of an area one needs at least to address the common assessment parameters listed in the four categories of the assessment procedure.

To carry out the classification of the eutrophication status of areas of the maritime region each Contracting Party should undertake a number of steps, which are outlined below. The first step is to provide a score for each of the harmonised assessment criteria being applied according to Table 6.14. The second step will bring these scores together according to Table 6.15 to provide a classification of the area. The third step is to make an appraisal of all relevant information (concerning the harmonised assessment criteria their respective assessment levels and the supporting environmental factors), to provide a transparent and sound account of the reasons for establishing a particular status for the area.

Finally this process should enable the classification of the maritime area in terms of problem areas, potential problem areas, and non-problem areas.

Integration of Categorised Assessment Parameters for Classification

The assessment levels of the agreed harmonised assessment criteria form the basis of the first step of the classification.

The next step is the integration of the categorised assessment parameters mentioned in Table 6.14 to obtain a more coherent classification. For each assessment parameter of Categories I, II, III and IV mentioned in Table 6.14 it can be indicated whether its measured concentration relates to a problem area, a potential problem area or a non-problem area as defined in the OSPAR Strategy to Combat Eutrophication. The results of this step are summarised in Table 6.15 and explained below:

- a. Areas showing an increased degree of nutrient enrichment accompanied by direct and/or indirect/other possible effects are regarded as 'problem areas;
- b. Areas may show direct effects and/or indirect or other possible effects when there is no evident increased nutrient enrichment, e.g. as a result of transboundary transport of (toxic) algae and/or organic matter arising from adjacent/remote areas. These areas could be classified as 'problem areas';
- c. Areas with an increased degree of nutrient enrichment, but without showing direct, indirect/ other possible effects, are initially classified as 'potential problem areas';
- d. Areas without nutrient enrichment and related (in) direct/other possible effects are considered to be 'non-problem areas'.

Table 6.15. Integration of Categorised Assessment Parameters for Classification (see also Table 6.14.)

	Category I Degree of nutrient enrichment	Category II Direct Effects	Category III and IV Indirect effects/ other possible effects	Classification
A	+	+ ;	and/or +	problem area
В	-	+ 6	and/or +	problem area ³
С	+	-	-	potential problem area
D	-	-	-	non-problem area

^{(+) =} Increased trends, elevated levels, shifts or changes in the respective assessment parameters in Table 6.14.

Note: Categories I, II and/or III/IV are scored '+' in cases where one or more of its respective assessment parameters is showing an increased trend, elevated level, shift or change.

Supporting Environmental Factors

3.6 Region specific characteristics should be taken into account, such as physical and hydrodynamical aspects, and weather/climate conditions (see Figure 6.3.). These region specific characteristics may play a role in explaining the results of the classification.

_

^{(-) =} Neither increased trends nor elevated levels nor shifts nor changes in the respective assessment parameters in Table 6.14.

³ Caused by transport from other parts of the maritime area.

6.7. SUPPORTING ELEMENTS (HYDROMORPHOLOGICAL AND PHYSICO-CHEMICAL)

<u>Tools currently available in Member States to classify the general elements:</u>

- 6.7.1. A number of Member States have or are developing classification tools for all or most of the general supporting elements.
- 6.7.2. In the context of the Marine Strategy, the Commission will initiate action to prepare in collaboration with the regional marine conventions by 2006 a comprehensive assessment of the extent of marine eutrophication on the basis of a harmonised classification tool.
- 6.7.3. The OSPAR Common Procedure includes nutrients and could be tested by non-OSPAR Contracting Parties. One challenge is how to handle nutrients because the Comprehensive Procedure only handles winter values and has been developed for open seas.

Section 7 - Summary and Conclusions

7.1. Typology

- 7.1.1. Many Member States have started to develop a typology for transitional and coastal waters. This Guidance Document promotes the development of a harmonised European typology for transitional and coastal waters through the use of the factors for system B.
- 7.1.2. It is important to establish good links between typing experts in Member States with similar types. Collaboration is the most important process in reaching a harmonised elaboration of a pan-European basis for the implementation of the Water Framework Directive with regard to monitoring and assessment. Communication between experts in different Member States at the typology stage could aid with the implementation of the successive stages of the Directive such as the establishment of reference conditions and the intercalibration exercise.
- 7.1.3. In cases where Member States of an Ecoregion have similar coastlines experts should work together to develop a common set of surface water body types where possible. This process should result in a smaller number of water body types than if Member States work independently.
- 7.1.4. In addition, harmonisation of types between Member States should be encouraged to avoid:
 - the same surface water body type having different names; or
 - different surface water body types having the same name.

Such collaboration should also prevent disharmony in water body types at the borders between neighbouring Member States.

7.2. REFERENCE CONDITIONS

- 7.2.1. At present no reference networks of high status sites for transitional and coastal waters are known to exist within Europe that meet the requirements of the WFD.
- 7.2.2. To date the majority of monitoring within transitional and coastal waters has concentrated upon polluted areas rather than areas that will meet the definition of high status for the WFD. Data are not always available for all quality elements. Therefore, there is a need to start collecting data as soon as possible for the purposes of deriving biological reference conditions.

90

- 7.2.3. It should be emphasised that the derivation of reference conditions that encompass the full natural variability found within a water body type is likely to take many years. It will be an iterative process and will be assisted by the collection of monitoring data for the purposes of the Directive over the forthcoming years.
- 7.2.4. Member States with similar types should work together where possible in order to enable the sharing of reference conditions.
- 7.2.5. Member States should collaborate as soon as possible to start developing a European reference network of high status sites.

7.3. CLASSIFICATION

- 7.3.1. Section 6 of this Guidance is a toolbox which contains existing classification schemes and tools that may be suitable for testing by Member States. Those classification tools which currently exist have generally not been tested against the normative definitions (Annex V Tables 1.2.) and descriptions of high, good and moderate status for each of the quality elements in transitional and coastal waters (Annex V Tables 1.2.3. and 1.2.4.).
- 7.3.2. As classification tools are developed within Member States, experts are encouraged to exchange information and knowledge gained from testing. It is likely that Member States with similar types may find that they can use the same classification tools.
- 7.3.3. Once classification tools have been developed and tested it will be possible to develop further guidance on the setting of EQRs and the boundaries between high/good, and good/moderate status.
- 7.3.4. It is recognised that this Guidance does not give specific advice on setting EQR values and on the statistical issues surrounding classification. It is suggested that this work needs to be taken further. The development of classification tools will require the gathering of data from a wide range of sites at different status. It should be noted that robust classification tools require many years of data, for example, the South African Fish Classification tool in Section 6.5.6. was developed after seven years of intensive data collection.

7.4. THE PROMOTION OF COMMUNICATION

- 7.4.1. The establishment of the COAST working group has brought together experts from across Europe who are involved in the implementation of the WFD with regard to transitional and coastal waters.
- 7.4.2. The establishment of the COAST working group has highlighted that communication and collaboration between experts from different Member States is an important and integral part in the implementation of all parts of the Directive. Communication and collaboration between those people who are implementing the Directive both within and between Member States is essential to ensure the effective and integrated implementation of the Directive both within Member States and across Europe and to exchange knowledge and experience.

References

- Adriaenssens, V., Goethals, P.L.M., Breine, J.J., Maes, J., Simoens, I., Ercken, D., Belpaire, C., Ollevier, F. & De Pauw, N. (2002a). Importance of references in the development of an estuarine fish index in Flanders (in Dutch). *Landschap* **19**: 59-62.
- Adriaenssens, V., Goethals, P.L.M., De Pauw, N., Breine, J.J., Simoens, I., Maes, J., Ercken, D., Belpaire, C. & Ollevier, F. (2002b). Development of an estuarine fish index in Flanders (in Dutch). *Water*, **June 2002**, 1-13.
- Agència Catalana de l'Aigua and Centre d'Estudis Avançats de Blanes (2002). Method for monitoring littoral benthic communities. Explanation of the methodology. Agència Catalana de l'Aigua, Departament de Medi Ambient, Generalitat de Catalunya, web page: www.gencat.es/aca. Centre d'Estudis Avançats de Blanes, Consejo Superior de Investigaciones Científicas (CSIC). web page: www.ceab.csic.es
- Borja, A., J. Franco & V. Pérez, 2000. "A Marine Biotic Index to establish the ecological quality of soft-bottom benthos within European estuarine and coastal environments". *Marine Pollution Bulletin* **40 (12)**: 1100-1114.
- Clark K.R & Warwick R.M (1994). Change in marine communities: an approach to statistical analysis and interpretation. Plymouth, Plymouth Marine Laboratory. 144pp.
- Cooper, J.A.G., Ramm, A.E.L. & Harrison, T.D. (1994). The Estuarine Health Index: A new approach to scientific information transfer. **Ocean & Coastal Management**. **25**: 103-141.
- Glémarec, M. (1986). Ecological impact of an oil-spill: utilization of biological indicators. IAWPRC-NERC Conference, July 1985. *IAWPRC Journal* **18**, 203-211.
- Glémarec, M. and Hily, C. (1981). Perturbations apportées à la macrofaune benthique de la baie de Concarneau par les effluents urbains et portuaires. *Acta Oecologica Oecologia Applicata* **2**, 139-150.
- Goethals, P.L.M., Adriaenssens, V., Breine, J., Simoens, I., Van Liefferinghe, C., Ercken, D., Maes, J., Verhaegen, G., Ollevier, F., De Pauw, N. & Belpaire, C. (2002). Developing an index of biotic integrity to assess fish communities of the Scheldt estuary in Flanders (Belgium). In press: *Aquatic Ecology*.
- Grall, J. and Glémarec, M. (1997). Using biotic indices to estimate macrobenthic community perturbations in the Bay of Brest. *Estuarine, Coastal and Shelf Science* **44** (suppl. A), 43-53.

- Harrison T.D., Cooper J.A.G. & Ramm A.E.L. (2000). State of South African Estuaries. Geomorphology, Ichthyofauna, Water Quality and Aesthetics. State of the Environment Series Report No 2. Department of Environmental Affairs & Tourism, South Africa. www.environment.gov.za/soer/reports/index.htm ISBN 0-621-30287-2.
- Hily, C. (1984) Variabilité de la macrofaune benthique dans les milieux hypertrophiques de la Rade de Brest. Thèse de Doctorat d'Etat, Univ. Bretagne Occidentale. Vol. 1, 359 pp; Vol. 2, 337 pp.
- Hily, C., Le Bris, H. and Glémarec, M. (1986). Impacts biologiques des emissaries urbains sur les emissaries urbains sur les ecosystems benthiques. *Oceanis* **12**, 419-426.
- Hurlbert, S.H. (1971). The non-concept of species diversity. *Ecology* **23**: 577-586.
- Majeed, S.A. (1987). Organic matter and biotic indices on the beaches of North Brittany. *Marine Pollution Bulletin* **18** (9), 490-495.
- Molvær, J., Knutzen, J., Magnusson, J., Rygg, B., Skei, J.M. & Sørensen, J. (1997). Classification of environmental quality in fjords and coastal waters. A guide. Veiledning 97:03. Norwegian Pollution Control Authority, Oslo. 35 pp. [in Norwegian]
- Orfanidis, S., Panayotidis, P. and. Stamatis, N. (2002). Ecological evaluation of transitional and coastal waters: A marine benthic macrophytes-based model. Mediterranean Marine Science, 2/2: 45-65.
- OSPAR (1997). Common Procedure for the Identification of the Eutrophication Status of the Maritime Area. Agreement 1997-11.
- Shannon, C. E., and Weaver, W. W. (1963). The mathematical theory of communication. University Illinois Press, Urbana, p. 1-117.
- Simboura, N. and Zenetos, A., in press (2002). Benthic indicators to use in Ecological Quality classification of Mediterranean soft bottom marine ecosystems, including a new Biotic Index. Mediterranean Marine Science, 3/2: 77-111.
- Swedish Environmental Protection Agency (2000). Report 5052: Environmental Quality Criteria, Coasts and Seas. web page: www.environ.se
- Ter Braak, C. J. F. (1988). CANOCO a FORTRAN programme for canonical community ordination by (partial) (detrended) (canonical) correspondence analysis (version 2.1). T.N.O. Institute of Applied Computer Science. Wageningen.
- <u>WFD CIS Guidance Document No. 7 (Jan 2003)</u>. *Monitoring under the Water Framework Directive*. Published by the Directorate General Environment of the European Commission, Brussels, ISBN No. 92-894-5127-0, ISSN No. 1725-1087.

- WFD CIS Guidance Document No. 4 (Jan 2003). *Identification and Designation of Artificial and Heavily Modified Waterbodies*. Published by the Directorate General Environment of the European Commission, Brussels, ISBN No. 92-894-5124-6, ISSN No. 1725-1087.
- WFD CIS Guidance Document No. 2 (2003). *Identification of Waterbodies*. Published by the Directorate General Environment of the European Commission, Brussels, ISBN No. 92-894-5122-X, ISSN No. 1725-1087.
- WFD CIS Guidance Document No. 6 (Dec 2002). Towards a Guidance on establishment of the intercalibration network and the process on the intercalibration exercise. Published by the Directorate General Environment of the European Commission, Brussels, ISBN No. 92-894-5126-2, ISSN No. 1725-1087.
- WFD CIS Guidance Document No. 3 (Dec 2002). Analysis of Pressures and Impacts. Published by the Directorate General Environment of the European Commission, Brussels, ISBN No. 92-894-5123-8, ISSN No. 1725-1087.
- WFD CIS Guidance Document No. 5 (March 2003). Rivers and Lakes Typology, Reference Conditions and Classification Systems. Published by the Directorate General Environment of the European Commission, Brussels, ISBN No. 92-894-5614-0, ISSN No. 1725-1087.
- WFD CIS Technical Report No. 2 (Aug 2002). *Identification of River Basin Districts in Member States Overview, criteria and current state of play.* Published by the Directorate General Environment of the European Commission, Brussels.
- Whitfield, A.K. & Elliott, M. (2002). Fisheries as indicators of environmental and ecological changes within estuaries a review of progress and some suggestions for the future. In Press: Journal of Fish Biology.

Annex A - Key Activities and the Working Groups of the Common Implementation Strategy

Key Activity 1: Information Sharing

- 1.1. Tools for Information sharing
- 1.2. Raising Awareness

Key Activity 2: Develop Guidance on Technical Issues

- 2.1. Guidance on the analysis of pressures and impacts
- 2.2. Guidance on the designation of heavily modified bodies of water
- 2.3. Guidance on classification of inland surface water status and identification of reference conditions
- 2.4. Guidance on the development of typology and classification systems of transitional and coastal waters
- 2.5. Guidance for establishing the intercalibration network and intercalibration exercise
- 2.6. Guidance on economic analysis
- 2.7. Guidance on monitoring
- 2.8. Guidance on tools on assessment and classification of groundwater
- 2.9. Guidance on best practices in river basin management planning

Key Activity 3: Information and Data Management

3.1. Development of a shared Geographical Information System

Key Activity 4: Application, testing and validation

4.1. Integrated testing of guidelines in pilot river basins

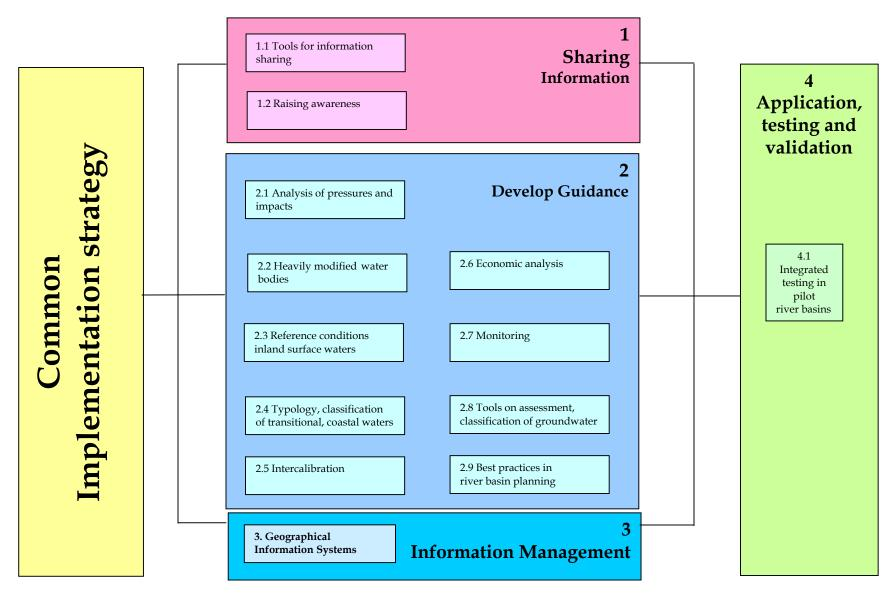


Figure A.1. Overall structure of the Common Implementation Strategy.

Annex B - Members of the COAST Working Group

This list is by no means exhaustive. There were many other people who had an input to the writing of the Guidance Document.

Secretariat

Role	Name	Organisation	Postal Address	Email Address	Telephone Number
Working Group Leader	Claire Vincent	Environment and Heritage Service	Calvert House, 23 Castle Place, Belfast, United Kingdom, BT1 1FY	claire.vincent@doeni.gov.uk	+44 2890 254823
Working Group Co- ordinator	Julia Haythornthwaite	Scottish Environment Protection Agency	Clearwater House, Heriot Watt Research Park, Avenue North, Riccarton, Edinburgh. EH14 4AP	julia.haythornthwaite@sepa. org.uk	+44 131 449 7296

Steering Group Members

Member State	Name	Organisation	Postal Address	Email address	Telephone Number
European Commission	Ben van de Wetering	EC	DG Environment Avenue Beaulieu 9, 3/139	Ben.VAN-DE- WETERING@cec.eu.int	+32 2 29 50214
EEA	Anita Kuenitzer	EEA	Kongens Nytorv 6, 1050 Kopenhagen, Denmark	anita.kuenitzer@eea.eu.int	+45 33 36 71 55
EEA	Kari Nygaard	Norwegian, Institute for Water Research (NIVA)	Brekkeveien 19, P.O.Box 173, Kjelsaas, N-0411 Oslo, Norway	kari.nygaard@niva.no	+ 47 2218 5100
France	Yves Auffret	Ministry of Ecology and Sustainable Development	20, avenue de Ségur, 75032 Paris 07 SP	yves.auffret@environnement. gouv.fr	+ 33 142 1925 91

Member State	Name	Organisation	Postal Address	Email address	Telephone Number
France	Franck Bruchon	Seine-Normandie Water Agency	Directorate of Environmental Research, Prospective and Evaluation Marine and Coastal Division 21, rue de l'Homme-de-Bois 14600 HONFLEUR FRANCE	bruchon.franck@aesn.fr	+33 231 81 62 62
Germany	Uli Claussen	Umweltbundesamt (UBA)	Bismarckplatz 1, D14193, Berlin	ulrich.claussen@uba.de	+49 30 8903 2810
Germany	Hartmut Heinrich	Bundesamt fuer Seeschifffahrt und Hydrographie (BSH)	Planung und Koordinier ung der Meeresueberwachung (M51), Bernhard- Nocht-Str. 78, 20359 Hamburg, Germany	hartmut.heinrich@bsh.de	+49 40 3190 3510
Sweden	Sif Johannson	Swedish Environment Protection Agency	Environmental Impacts Section, Environmental Assessment Department, Swedish Environmental Protection Agency, S-106 48.	sif.johansson@environ.se	+46 8 698 1664
Sweden	Tove Lundeberg	Swedish Environment Protection Agency	Monitoring Section, S 16048 Stockholm, Sweden	tove.lundeberg@environ.se	+46 8 698 16 11
Sweden	Roger Sedin	Swedish Environment Protection Agency	Environmental Impacts Section, Environmental Assessment Department, Swedish Environmental Protection Agency, S-106 48.	roger.sedin@environ.se	+46 8-698 13 75
UK	Anton Edwards	Scottish Environment Protection Agency	Clearwater House, Heriot Watt Research Park, Avenue North, Riccarton, Edinburgh, EH14 4AP	anton.edwards@sepa.org.uk	+44 131 449 7296
UK / Intercalibration Link	Peter Holmes	Scottish Environment Protection Agency	5 Redwood Crescent Peel Park, East Kilbride G74 5TT	peter.holmes@sepa.org.uk	+44 1355 574 240
UK	Dave Jowett	Environment Agency of England & Wales	Rio House, Aztec West, Almondsbury, Bristol, BS32 4UD	dave.jowett@environment- agency.gov.uk	+44 1454 624400

Member State	Name	Organisation	Postal Address	Email address	Telephone Number
WG 2.7 (Monitoring)	Gianna Casazza	National Environmental Protection Agency (ANPA)	Dipartimento Stato dell'Ambiente, Controlli e Sistemi Informativi Via Vitaliano Brancati 48 00144 Roma	casazza@anpa.it	+06 50072838

Working Group Members

Member State	Name	Organisation	Postal Address	Email address	Telephone Number
Belgium	Michael Kyramoarios	MUMM	Gulledelle 100, 1200 Brussels	m.kyramarios@mumm.ac.be	+32 2 773 21 29
Belgium	Erika Van der Bergh	Instituut voor Natuurbehoud	Kliniekstraat 25, 1070 Brussels	erika.van.den.bergh@instnat. <u>be</u>	02/558 1820
CHARM Project	Trine Christiansen	Department of Marine Ecology	National Environmental Research Institute, Frederiksborgvej 399, PO Box 358, DK -4000 Roskilde	trc@dmu.dk	+45 46 30 18 57
Cyprus	Loizos Loizides	Ministry of Agriculture, Natural Resources and Environment	Fisheries Department and Marine Research, CY-1416 Nicosia	lloizides@cytanet.com.cy	+357 2 807807
Denmark	Henning Karup	Danish Environmental Protection Agency	Marine Division, Strandgade 29, DK- 1401 Copenhagen	hpk@mst.dk	+ 45 32 66 04 47
European Commission	Joachim d'Eugenio	European Commission (DG Env)	Rue de la Loi/Wetstraat 200, B-1049 Bruxelles	joachim.d'eugenio@cec.eu.int	+32 2 299 0355
EC Joint Research Centre	Guido Premazzi	EC Joint Research Centre	TP 290 I-21020 Ispra (VA) Italy	guido.premazzi@jrc.it	+ 39 0 332 79 91 11

Member State	Name	Organisation	Postal Address	Email address	Telephone Number
EEB	Isabel Noronha	EEB	R. Sarmento Beires, no 15-8 Esq, 1900- 410 Lisboa, Portugal	nop03898@mail.telepac.pt	+351 289 800 927
EUREAU	Pere Malgrat	EUREAU	Clabsa, Acer 16, 08038 Barcelona, Spain	pere@clabsa.es	+34 93 289 68 00
Finland	Pirkko Kauppila	Finnish Environment Institute (SYKE)	P.O. Box 140 FIN-00251, Helsinki	pirkko.kauppila@vyh.fi	+358 9 403 00226
Germany	Joerg Janning	Neidersachsisches Umweltministerium	Postfach 4107, D30041 Hanover	joerg.janning@mu.niedersach sen.de	+49 511 1203362
Germany	Heinz-Jochen Poremski	Federal Environment Agency	PO Box 33 00 22, D-14191 Berlin	<u>heinz-</u> jochen.poremski@uba.de	+49 30 8903 2405
Greece	Vangelis Papathanassiou	National Centre for Marine Research	Agios Kosmas, Hellinikon, Athens 16604, Greece	vpapath@fl.ncmr.gr	+301 9653520
Greece	Mika Simboura	National Centre for Marine Research	Anavissos 190 13, PO Box 712, Greece	msim@ncmr.gr	+02910.76.373
Italy	Anna Maria Cicero	ICRAM - Central Institute of Marine Research.	Via di Casalotti 300 - 00166 - ROMA Italy	am.cicero@icram.org	+39 06 61570454
Italy	Franco Giovanardi	ICRAM - Central Institute of Marine Research.	Via di Casalotti 300 - 00166 - ROMA Italy	f.giovanardi@icram.org	+39 06 61570401
Latvia	Andris Andrushaitis	Institute of Aquatic Ecology	University of Latvia, 3 Miera Street, Salaspils, LV2169 Latvia	hydro@hydro.edu.lv	+371 2945405
Netherlands	Rob Leewis	RIVM	PO Box 1, 3720 BA Bilthoven, The Netherlands	rob.leewis@rivm.nl	+ 31 30 274 2695
Netherlands	Jannette Van Buuren	Ministry of Transport. Public Works and Water Management	Directorate-General for Public Works and Water Management, National Institute for Coastal and Marine Management/ RIKZ, PO Box 20907, 2500 EX Den Haag, Kortenaerade 1, The Netherlands	j.t.vbuuren@rikz.rws.minven w.nl	+31 703 114 357

Member State	Name	Organisation	Postal Address	Email address	Telephone Number
Norway	Per Erik Iversen	Norwegian Pollution Control Authority (NPCA)	P.O. Box 8100, Dep. N - 0032, Oslo, Norway	per-erik.iversen@sft.no	+ 47 22 57 34 84
Norway	Lárus Thór Kristjánsson	Directorate of Fisheries	Strandgaten 229, Pb 185 Sentrum, N- 5804 BERGEN, Norway	larus- thor.kristjansson@fiskeridir.d ep.no	+47 55 23 83 60
Portugal	João Gomes Ferreira	IMAR - New Univ. Lisbon	IMAR, DCEA, Fac.Ciencias e Tecnologia, Qlta Torre, 2825-114 Monte de Caparica, Portugal	joao.imar@mail.telepac.pt	+351-21- 2948300 Ext 10117
Portugal	Laudemira Ramos	Instituto da Agua	AV. Gago Coutinho, 30, 1049-066 Lisboa Portugal	lramos@tote.inag.pt	+ 351 8430400
Republic of Ireland	Peter Cunningham	Environmental Protection Agency	EPA Regional Inspectorate, Richview, Clonskeagh, Dublin 14. Republic of Ireland	p.cunningham@epa.ie	+ 353 1 285 268 0141
Republic of Ireland	Francis O'Beirn	Marine Institute - Technical Support Base,	Parkmore Industrial Estate, Galway, Republic of Ireland	francis.obeirn@marine.ie	+ 353 91 773900
Slovenia	Jasna Grbović	Environmental Agency of the Republic of Slovenia	Ministry for Environment and Spatial Planning, SI-1000 Ljubljana, Vojkova 1/b, Slovenia	jasna.grbovic@rzs-hm.si	+386 1 478 4188
Spain	Enrique Ballesteros	Centre d'Estudis Avancats de Blanes, Consejo Superior de Investigaciones Cientificas (CSIC)	Cami Sta. Barbara s/n, 17300 Blanes, Girona, Spain	kike@ceab.csic.es	+ 34 972 336101
Spain	Javier Franco	AZTI Foundation	Departamento de Oceanografía, AZTI, Herrera Kaia, Portualdea s/n, 20110 Pasaia Spain	jfranco@pas.azti.es	+ 34 943 004800
Spain	Maria Rodriguez de Sancho	Directorate General of Coasts	Ministry of Environment, Pza San Juan de la Cruz s/n, 28071 Madrid - Spain	mjrodriguez@m.dgc.mma.es	+34 91 597 66 52

Annex C - List of Reference Conditions Studies

The following table lists all the pilot studies that were carried out within the COAST working group. It is recognised that not all of these areas are in high status. Some are 'best of type' and may equate to good status.

For further information regarding these pilot studies please contact one of the COAST representatives from the respective Member State.

Table C.1. List of Pilot Studies.

Site	Member State	Coastal or Transitional
Randers Fjord	Denmark	Coastal
Rio Formosa, (mesotidal shallow ria)	Portugal	Coastal
Mira Estuary, (Mesotidal torrential estuary)	Portugal	Transitional
Loch Creran and Loch Ardbhair, Scotland	United Kingdom	Coastal
Strangford Lough, Northern Ireland	United Kingdom	Coastal
Northern part of South Evvoikos Gulf	Greece	Coastal
Southern part of South Evvoikos Gulf	Greece	Coastal
Tsoukalio, Rhodia and Tsopeli lagoon complex	Greece	Transitional
North Sea Skagerrak Open Rocky Coast	Norway	Coastal

Annex D - Glossary

Term	Definition
AMAP	Arctic Monitoring and Assessment Programme established in 1991 to implement certain components of the Arctic Environmental Protection Strategy.
Angiosperm	Flowering plant.
Bar-built estuary	An estuary characterised by a bar across the mouth. Usually associated with the availability of large volumes of sediment and a restricted tidal range.
Barcelona Convention	Convention for the Protection of the Mediterranean Sea against Pollution adopted in Barcelona on 16 February 1976.
Baseline for Territorial Waters	According to the United Nations Convention on the Law of the Sea the baseline is measured as the low-water line except along the mouths of estuaries and heads of bays where it cuts across open water. Along highly indented coastlines, bays, mouths of estuaries or coastlines with islands, the baseline can be drawn as a straight line. Each Member State has a legislative baseline associated with this definition.
Benthic Invertebrate Fauna	Invertebrate animals living at least for part of their lifecycles on or in the benthic substrates of rivers, lakes, transitional waters or coastal waters
BEQUALM	Biological Effects Quality Assurance in Monitoring Programmes.
Birds Directive	Council Directive 79/409/EEC of 2 April 1979 on the conservation of wild birds
Catchment	Refer to definition of 'River Basin' in Article 2 of the WFD (2000/60/EC)
Deterioration	A reduction in quality of one or more of the quality elements.
Diffuse Source Pollution ⁴	Pollution which originates from various activities, and which cannot be traced to a single source and originates from a spatially extensive land use (e.g. agriculture, settlements, transport, industry). Examples for diffuse source pollution are atmospheric deposition, run-off from agriculture, erosion, drainage and groundwater flow.
Discharge ⁵	The release of polluting substances from individual or diffuse sources in the installation through effluent directly or indirectly into water bodies as defined under Article 2 (1) of Directive 2000/60/EC.
Diurnal tidal cycle	Tide which has a period or cycle of approximately one tidal day (about 25 hours). Diurnal tides usually have one high and one low tide each day.

⁴ Interim working definition. Discussions in the context of the WFD implementation are ongoing. ⁵ Interim working definition. Discussions in the context of the WFD implementation are ongoing.

Term	Definition
Ecological Quality	Ratio representing the relationship between the values of the
Ratio	biological parameters observed for a given body of surface water and
	values for these parameters in the reference conditions applicable to
	that body. The ratio shall be represented as a numerical value
	between zero and one, with high ecological status represented by
	values close to one and bad ecological status by values close to zero (Annex V 1.4(ii)).
Fac marian	The geographical areas illustrated in Annex XI Maps A (rivers and
Eco-region	lakes) and B (transitional waters and coastal waters).
EU Marine Strategy	Part of the 6 th Environment Plan in order to develop a strategy for the
EU Marine Strategy	marine environment in collaboration with all major stakeholders. The
	aim is for a joint Europe wide assessment to be published by 2010.
Habitats Directive	Directive 92/43/EEC of 21 May 1992 on the conservation of natural
Timbruits Birective	habitats and of wild fauna and flora.
HELCOM	Convention on the Protection of the Marine Environment of the
Convention	Baltic Sea Area, 1992 which entered into force on 17 January 2000
	(otherwise known as the Helsinki Convention).
Hydromorphology	The physical characteristics of the shape, the boundaries and the
	content of a water body. The hydromorphological quality elements
	for classification of ecological status are listed in Annex V.1.1 and
	are further defined in Annex V.1.2 of the Water Framework
	Directive. International Council for the Exploration of the Sea which
ICES	coordinates and promotes marine research in the North Atlantic.
Immaat	The environmental effect of a pressure (e.g. fish killed, ecosystem
Impact	modified).
Intercalibration	An exercise facilitated by the Commission to ensure that the
Three campi acion	high/good and good/moderate class boundaries are consistent with
	the normative definitions in Annex V Section 1.2 of the Directive and
	are comparable between Member States (see Guidance produced by
	WG 2.5) (Annex V 1.4. (iv)).
Isohaline	A line connecting points of equal salinity (OSPAR QSR 2000 North
	Sea).
Lagoon	Isolated saline water. Enclosed bodies of water, separated or partially
6	separated from the sea.
Macrophyte ⁶	All aquatic higher plants, mosses and characean algae, but excluding single celled phytoplankton or diatoms.
	An introduced species that would not naturally occur in that water
Non-Indigenous	body.
Species	
OSPAR Common	The Common Procedure for the Identification of the Eutrophication
Procedure	Status of the OSPAR Maritime Area.
OSPAR Convention	The Convention for the Protection of the Marine Environment of the
	North-East Atlantic which replaces the former Oslo and Paris
	Conventions. The Convention entered into force on 25 March 1998.

⁶ Interim working definition. Discussions in the context of the WFD implementation are ongoing.

Term	Definition
Phytoplankton	Unicellular algae and cyanobacteria, both solitary and colonial, that live, at least for part of their lifecycle, in the water column of surface water bodies.
Point source pollution	Pollution arising from a discrete source, e.g. the discharge from a sewage treatment works
Pressure ⁷	The direct effect of the driver (for example, an effect that causes a change in flow or a change in the water chemistry of surface and groundwater bodies.
QUASIMEME	Quality Assurance in Marine Environmental Monitoring in Europe.
RAMSAR Convention	The Convention on Wetlands, signed in Ramsar, Iran, in 1971, is an intergovernmental treaty which provides the framework for national action and international cooperation for the conservation and wise use of wetlands and their resources.
RDM – INSPIRE	Reference Data and Metadata - Inspire Working Group
Reference conditions	For any surface water body type reference conditions or high ecological status is a state in the present or in the past where there are no, or only very minor, changes to the values of the hydromorphological, physico-chemical, and biological quality elements which would be found in the absence of anthropogenic disturbance. Reference conditions should be represented by values of the biological quality elements in calculation of ecological quality ratios and the subsequent classification of ecological status.
Register of Protected Areas	A register of areas lying within the river basin district which have been designated as requiring special protection under specific Community legislation for the protection of their surface water and groundwater, or for the conservation of habitats and species directly depending on water (see Annex IV). This register must be completed by December 2004 (Art 6, 7 and Annex IV).
River Basin Management Plan	A plan that must be produced for each River Basin District within a Member State in accordance with Article 13. The plan shall include the information detailed in Annex VIII.
Salt marsh	An area of coastal grassland that is regularly flooded by seawater.
Shellfish Waters Directive	Council Directive of 30 October 1979 on the quality required of shellfish waters (79/923/EEC).
Specific Pollutants	Pollution by all priority substances defined as being discharged into the body of water; and pollution by other substances identified as being discharged in significant quantities into the body of water (Annex V, 1.1)
Specific Non- Synthetic Pollutants	Naturally occurring priority substances identified as being discharged into the body of water and other substances identified as being discharged in significant quantities into the body of water (Annex V 1.1).

⁷ Interim working definition. Discussions in the context of the WFD implementation are ongoing.

Term	Definition
Specific Synthetic Pollutants	Man-made priority substances identified as being discharged into the body of water and other substances identified as being discharged in significant quantities into the body of water (Annex V 1.1)
Strategic Co- ordination Group	A group led by the Commission with participants from all Member States which was established to co-ordinate the work of the different working groups of the Common Implementation Strategy.
Taxa	Taxonomic groups of any rank.
Territorial waters	The breadth of waters extending out to 12 nautical miles from the baseline defined under the United Nations Convention on the Law of the Sea, 1982.
Toxic Algae	Species of algae that produce harmful toxins.
Transboundary	Crossing the boundary between Member States, River Basin Districts etc.
UNEPMAP	United Nations Environment Programme Mediterranean Action Plan.
Unit cost	The cost of producing one unit of a product.**
Urban Waste Water Treatment Directive	Council Directive of 21 May 1991 concerning urban waste water treatment (91/271/EEC).
Wetland	Refer to Guidance on wetlands currently under preparation.

14 KH-51-03-196-EN-N





OFFICE FOR OFFICIAL PUBLICATIONS OF THE EUROPEAN COMMUNITIES

L-2985 Luxembourg

ISBN: 92-894-5125-4 ISSN: 1725-1087

See our publications catalogue at: http://europa.eu.int/comm/environment/pubs/home.htm